## CULTURAL RESOURCES SUPPORTING DOCUMENT

## THIS PAGE INTENTIONALLY LEFT BLANK

### TABLE OF CONTENTS

1.0 1.1	TRIBAL CONSULTATION			
1.2	Example Tribal Section 106 Letter			
1.3	Native American Tribes Mailing List			
1.4	Tribal Responses	1-16		
2.0 2.1	STATE HISTORIC PRESERVATION OFFICER (SHPO) SCOPING LETTERS Arizona State Historic Preservation Office Scoping Letter			
2.2	New Mexico State Historic Preservation Office Scoping Letter	2-2		
	2.2.1 New Mexico State Historic Preservation Office Scoping Letter Response	2-3		
3.0 3.1	STATE HISTORIC PRESERVATION OFFICER (SHPO) SECTION 106 LETTERS Arizona State Historic Preservation Office Section 106 Letter			
3.2	3.1.1 Arizona State Historic Preservation Office Section 106 Concurrence Letter New Mexico State Historic Preservation Office Section 106 Letter			
	3.2.1 New Mexico State Historic Preservation Office Section 106 Response Letter	3-13		
	<ul> <li>3.2.2 New Mexico Cultural Resource Information System Database Search Results</li></ul>			
	Concurrence Letter	3-21		

### LIST OF TABLES

Table 1.         Native American Tribes Consultation	
--	--

### LIST OF FIGURES

No table of figures entries found.

### **ACRONYMS AND ABBREVIATIONS**

- AFB Air Force Base
- Department of the Air Force DAF
- Environmental Impact Statement EIS
- ROI
- region of influence State Historic Preservation Officer SHPO

### 1.0 TRIBAL CONSULTATION

To support this Environmental Impact Statement (EIS), the Department of the Air Force (DAF) consulted on a government-to-government basis with potentially affected tribes in the region of influence (ROI) for the 492nd Special Operations Wing Beddown. The ROI includes Davis-Monthan Air Force Base (AFB), the area surrounding the base and the airspace and ranges proposed for use. Table 1 contains a summarized list of DAF communication with tribes in the ROI for Davis-Monthan AFB. All tribes listed in Table 1 received a letter requesting government-to-government consultation under Section 106 of the National Historic Preservation Act.

Follow-up correspondence was conducted for tribes that did not respond to initial consultation and coordination efforts. This additional outreach included additional telephone and email letter correspondence. Section 106 consultation is considered complete and Davis-Monthan AFB will continue to coordinate with interested tribes throughout the EIS process.

Tribe	Summary Response	Section 106 Letter	Follow-Up Correspondence (email/phone calls)
Ak-Chin Indian Community	None to date	9/27/24	UPS package signed for on 9/30/24 by Thomas. Called 10/17/24, confirmed receipt. Called on 11/6/24 and spoke was told a formal response will be sent out. No additional correspondence received.
Fort McDowell Yavapai Nation, Arizona	None to date	9/27/24	Called 10/10/24. Letter received. Called on 11/6/24, could not leave voice mail. No additional correspondence received.
Fort Sill Apache Tribe of Oklahoma	None to date	9/27/24	Called 10/17/24. Letter was emailed on 10/17/24. Called on 11/6/24, left voice mail. No additional correspondence received.
Gila River Indian Community	Concur with findings but defer to Tohono O'odham Nation	9/27/24	Called 10/17/24. Letter received. Received letter dated 10/21/24. Concur with findings.
Hopi Tribe of Arizona	None to date	9/27/24	Called 10/17/24. Left voice mail. Certified mail received on 10/2/24. Called on 11/6/24, left voice mail. No additional correspondence received.
Jicarilla Apache Nation	This EIS would not affect them and no concerns.	9/27/24	Certified mail received on 10/2/24. Called 10/17/24. Left voice mail. Called on 11/6/24, left voice mail. Barbara Long spoke with the THPO in November 2024. The THPO stated that this

Table 1.Native American Tribes Consultation

Table 1. Native American Tribes Consultation			
Tribe	Summary Response	Section 106 Letter	Follow-Up Correspondence (email/phone calls)
			EIS would not affect them and they have no concerns. No additional correspondence received.
Mescalero Apache Tribe of the Mescalero Reservation	None to date	9/27/24	Called on 10/17/24. Letter received. Called on 11/6/24, left voice mail. No additional correspondence received.
Pascua Yaqui Tribe of Arizona	Concur but concerned about low flight decks, supersonic flight and chaff and flare	9/27/24	Email dated 10/25/24. Concur but concerned about low flight decks, supersonic flight and chaff and flare No additional correspondence received.
Pueblo of Zuni	None to date	9/27/24	Certified mail received on 10/4/24. Called 10/15/24. Left voice mail. Called on 11/5/24 and left voice mail. No additional correspondence received.
Salt River Pima-Maricopa Indian Community of the Salt River Reservation, Arizona	None to date	9/27/24	UPS signed for on 9/30/24 by Soliz. Called 10/17/24. Left voice mail. Called on 11/5/24 and left voice mail. No additional correspondence received.
San Carlos Apache Tribe of the San Carlos Reservation, Arizona	Concur with findings.	9/27/24	Called 10/17/24. Left voice mail. No additional correspondence received.
Tohono O'odham Nation	No comments or concerns	9/27/24	Letter was emailed on 10/15/24. Called 10/15/24. Called on 11/5/24 and spoke with THPO. No additional correspondence received.
Tonto Apache Tribe of Arizona	None to date	9/27/24	UPS signed for on 9/27/24 by Richard. Called 10/17/24. Left voice mail. No additional correspondence received.
White Mountain Apache Tribe	No adverse effect	9/27/24	Letter dated 6/6/24 states no adverse effects. Letter dated 10/17/24 states no adverse effects. No additional correspondence received.
Yavapai-Apache Nation of the Camp Verde Indian Reservation, Arizona	None to date	9/27/24	UPS package signed for on 9/30/24 by Smith. No additional correspondence received.

Table 1. Native American Tribes Consultation			
Tribe	Summary Response	Section 106 Letter	Follow-Up Correspondence (email/phone calls)
California Valley Miwok Tribe, California	No comments or concerns	9/27/24	Letter dated 10/7/24 states no comments. No additional correspondence received.
Campo Band of Diegueno Mission Indians of the Campo Indian Reservation, California	Defer to local tribes.	9/27/24	UPS signed for on 9/30/24 by Ashley Jones. Called 10/11/24. Will check mail and reply. Called on 11/5/24 and spoke with new CRM Daniel Tsosie who stated that this action is out of their territory and that they defer to local tribes. No additional correspondence received.
Chemehuevi Indian Tribe of the Chemehuevi Reservation, California	No comments or concerns	9/27/24	Called 10/10/24 and 10/17/24. Left voice mail. Called on 11/4/24 left voice mail. Letter returned undeliverable 11/5/24. Called Chairman Lodge on 11/14/24 and he stated that they have no issues with the action. No additional correspondence received.
Cocopah Tribe, Arizona	Defer to local tribes	9/27/24	Letter dated 10/3/24 stated they defer to local Tribes impacted by this project. No additional correspondence received.
Colorado River Indian Tribes of the Colorado River Indian Reservation, Arizona and California	None to date	9/27/24	UPS package signed for on 9/27/24 by LaFoon. Called 10/15/24. Left voice mail. Called on 11/4/24, left voice mail. No additional correspondence received.
Fort Mojave Indian Tribe, Arizona	None to date	9/27/24	UPS package signed for on 9/30/24 by Devita. Called 10/15/24. Will check for the letter. Called on 11/4/24 and spoke with tribal secretary, left message. No additional correspondence received.
Havasupai Tribe, Arizona	None to date	9/27/24	Certified mail received on 9/30/24. Called 10/17/24. Left message with tribal secretary for Chairwoman Jones. Called on 11/4/24, left voice mail. No additional correspondence received.

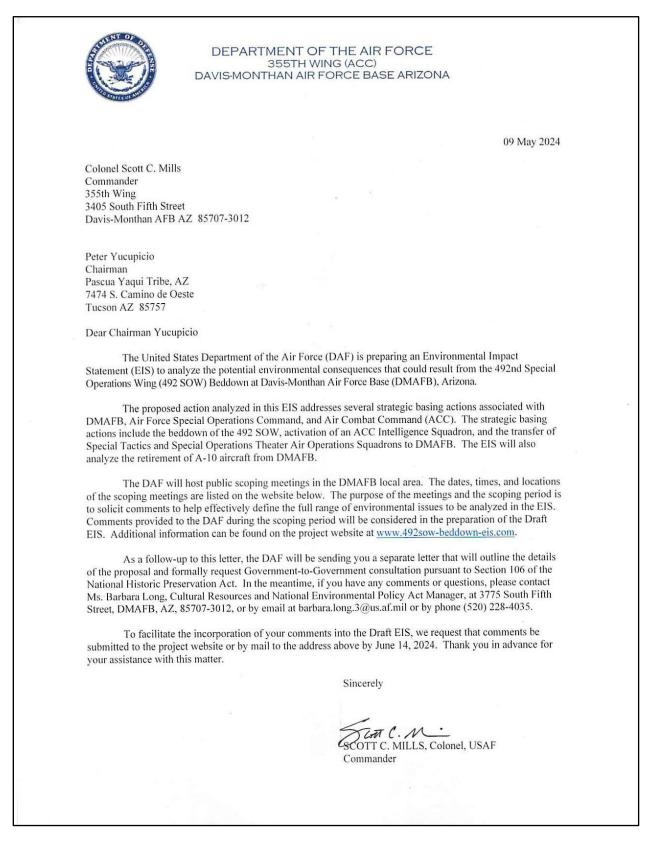
Table 1.Native American Tribes Consultation			
Tribe	Summary Response	Section 106 Letter	Follow-Up Correspondence (email/phone calls)
Hualapai Tribe, Arizona	Further consultation is not required but continue to send project information.	9/27/24	Called 10/10/24. Letter received. Received questionnaire dated 10/22/24. Further consultation is not required but continue to send project information. No additional correspondence received.
Kaibab Band of Paiute Indians, Utah	None to date	9/27/24	UPS package signed for on 9/30/24 by Stella. Called 10/11/24. Letter received. Called on 11/4/24 and left voice mail. No additional correspondence received.
Kickapoo Tribe of Oklahoma, Oklahoma	Would like to be included in Sect 106 Consultation	9/27/24	Certified mail received on 9/30/24. Called on 10/17/24. Left voice mail. Barbara Long emailed on 11/20/24 and received no response. No additional correspondence received.
Moapa Band of Paiute Indians, Arizona, New Mexico, and Utah	None to date	9/27/24	UPS package signed for on 9/27/24 by Heily. Called 10/10/24 and 10/17/24. Left voice mail. Called on 11/4/24 and left voice mail. No additional correspondence received.
Navajo Nation, Arizona, New Mexico, Utah, and Colorado	None to date	9/27/24	Certified mail picked up on 10/11/24. Called on 10/10/24. Called 11/4/24, left voice mail. No additional correspondence received.
Paiute Indian Tribe of Utah, Utah	Defer to local tribes	9/27/24	Called on 10/17/24. Will look for letter. UPS package signed for on 9/30/24 by Daxley. Called on 11/4/24 and was told that they are deferring to local tribes and will not be making a formal response. No additional correspondence received.
Quechan Tribe of the Fort Yuma Indian Reservation, California and Arizona	No comments or concerns	9/27/24	Email dated 10/17/24. No additional correspondence received.
San Juan Southern Paiute Tribe, Utah	None to date	9/27/24	Certified mail received on 10/2/24 No additional correspondence received.

492nd Special Operations Wing Beddown at Davis-Monthan Air Force Base Environmental Impact Statement

Table 1.Native American Tribes Consultation			
Tribe	Summary Response	Section 106 Letter	Follow-Up Correspondence (email/phone calls)
Ute Mountain Ute, Utah	None to date	9/27/24	Certified mail received on 10/2/24.Called on 10/16/24. Called on 11/4/24, received busy tone, unable to leave message No additional correspondence received.
Yavapai-Prescott Indian Tribe, Arizona	No comments or concerns	9/27/24	Email dated 10/17/24. No additional correspondence received.

## Table 1. Native American Tribes Consultation

### 1.1 Example Tribal Scoping Letter

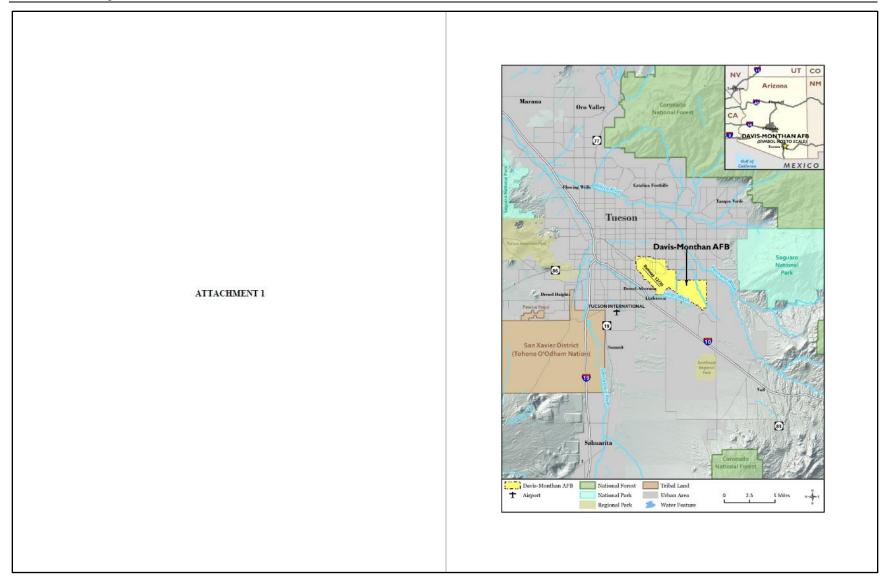


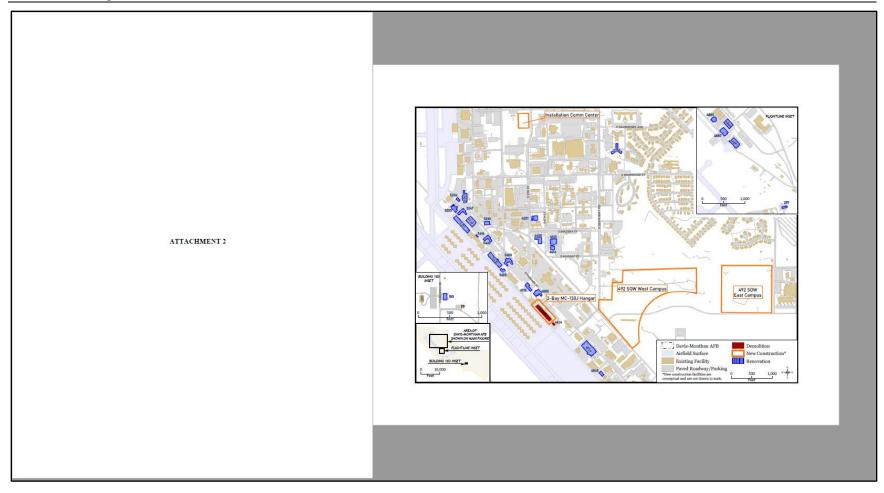
### **1.2 Example Tribal Section 106 Letter**

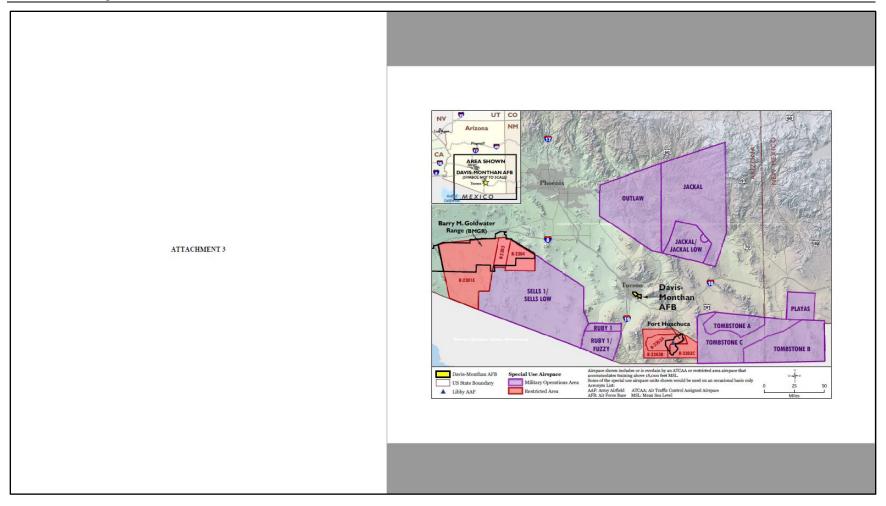
### DEPARTMENT OF THE AIR FORCE 2 355TH WING (ACC) DAVIS-MONTHAN AIR FORCE BASE, ARIZONA A-10 aircraft are retired and the 492 SOW is fully operational. Compared to interim conditions, munitions use within Barry M. Goldwater Air Force Range would be reduced by 768,185 rounds per year, and the use of defensive countermeasures (chaff and flares) would decrease by 45,680 per year. The reduction in aircraft operations, munitions, and defensive countermeasure use 10 September 2024 would reduce the amount of noise occurring below the airspace proposed for use and on existing ranges (Attachments 2 and 3). Under the No Action Alternative, the noise reductions would be Colonel Scott C. Mills less than under interim conditions. Commander 355th Wing The DAF has proposed that the Area of Potential Effect (APE) is the areas of ground 3405 S. Fifth Street disturbance associated with construction, demolition, and renovation at DMAFB and the primary Davis-Monthan AFB AZ 85707-3845 ranges and airspaces proposed for use. Based on the areas and facilities identified on Attachment 2 and the lack of archaeological sites, DMAFB has determined that there are no historic properties located within the DMAFB APE. A number of properties eligible for listing in the Jeffrey Blythe National Register of Historic Places exist in the portion of the APE beneath existing airspace Tribal Historic Preservation Officer (THPO) (Attachment 3). We have made a determination that no adverse effects would occur to historic Jicarilla Apache Nation properties in this portion of the APE. PO Box 507 Dulce NM 87528 Pursuant to Section 106 of the NHPA, we invite you to provide information on any properties of historic, religious, or cultural significance that may be affected by the proposed Dear Dr. Blythe undertaking, including compliance with the Native American Graves Protection and Repatriation Act. The DAF will also be inviting the Arizona State Historic Preservation Office (SHPO) and The purpose of this letter is to invite your Tribe to participate in consultation with Davis-New Mexico Historic Preservation Division (HPD) as consulting parties. Monthan Air Force Base (DMAFB) pursuant to Section 106 of the National Historic Preservation Act (NHPA). For questions or comments, please contact Ms. Barbara Long, DMAFB Cultural and Natural Resources and NEPA Program Manager, via email at barbara.long.3@us.af.mil or by The United States Department of the Air Force (DAF) is preparing an Environmental phone at (520) 228-4035. For matters related to government-to-government consultation, you Impact Statement (EIS) in accordance with the National Environmental Policy Act (Title 42 may contact me directly at (520) 228-3551. Please take this opportunity to complete the United States Code Section 4321 et seq.) (NEPA) to analyze the potential environmental Response and Preferences Form (Attachment 4) to state whether your Tribe is interested in consequences that could result from the beddown of the 492nd Special Operations Wing (492 consulting on the Proposed Action. Please return this completed form in the enclosed stamped SOW) at DMAFB, Arizona (Attachment 1). Therefore, the DAF is engaging early with all and self-addressed envelope (Attachment 5). Native American Tribes who may have a vested interest in this undertaking. Sincerely The Proposed Action analyzed in the EIS addresses several actions associated with Air Force Special Operations Command (AFSOC) and Air Combat Command (ACC) occurring on DMAFB. The actions include the beddown of the 492 SOW; the transfer of Special Tactics and Special Operations Theater Air Operations Squadrons to DMAFB; activation of an ACC Intelligence Squadron; and facilities and infrastructure construction, renovation, and demolition projects. This EIS will analyze Phase 2 of the A-10 retirement from DMAFB, which would result in a net decrease of operations in the Special Use Airspace over southern Arizona and southwestern New Mexico. The analysis will include "interim conditions," defined as the timeframe between the Phase 1 and Phase 2 A-10 retirements, along with alternatives to the 5 Attachments: Proposed Action including the No Action Alternative. Additional information about the 1. Regional Location Map-Davis-Monthan AFB Proposed Action can be found on the project website, http://www.492sow-beddown-eis.com. 2. APE Davis-Monthan AFB 3. Davis-Monthan AFB Airspace APE

Under the Proposed Action, when compared to interim conditions, there would be a net annual decrease of 8,828 aircraft operations in the airspace and ranges proposed for use once the

Response and Preferences Form
 Stamped, addressed return envelope







ATTACHMENT 4	<section-header><section-header><section-header><text></text></section-header></section-header></section-header>

ATTACHMENT 5	492nd SOW Beddown EIS 13397 Lakefoor Drive, Suite 100 Earth City, MO 63045 Barbara Long, PMAES, DAFC Cultural/Natural Resources & NEPA Manager 355 CES/CEIE 3775 South Fifth Street Davis-Monthan AFB AZ 85707-3012

### **1.3** Native American Tribes Mailing List

Table 2.Native American Tribes Mailing List			
Name	Tribe		
The Honorable Robert Miguel	Ak-Chin Indian Community		
Ms. Elaine Peters	Ak-Chin Indian Community		
The Honorable Lemuel Vincent	Ak-Chin Indian Community		
The Honorable Sandra Pattea	Fort McDowell Yavapai Nation, Arizona		
Ms. Clissene Lewis	Fort McDowell Yavapai Nation, Arizona		
The Honorable Paul J. Russell	Fort McDowell Yavapai Nation, Arizona		
The Honorable Jennifer Heminokeky	Fort Sill Apache Tribe of Oklahoma		
Mr. Leland Michael Darrow	Fort Sill Apache Tribe of Oklahoma		
The Honorable Pamela Eagleshield	Fort Sill Apache Tribe of Oklahoma		
The Honorable Stephen R. Lewis	Gila River Indian Community		
Ms. Reylynne Williams	Gila River Indian Community		
Mr. Larry Benallie. Jr.	Gila River Indian Community		
Mr. Stewart Koyiyumptewa	Hopi Tribe of Arizona		
The Honorable Timothy Nuvangyaoma	Hopi Tribe of Arizona		
The Honorable Craig Andrews	Hopi Tribe of Arizona		
Dr. Jeffrey Blythe	Jicarilla Apache Nation		
President	Jicarilla Apache Nation		
Vice-President	Jicarilla Apache Nation		
Ms. Holly Houghten	Mescalero Apache Tribe of the Mescalero Reservation		
The Honorable Thora Padilla	Mescalero Apache Tribe of the Mescalero Reservation		
The Honorable Duane Duffy	Mescalero Apache Tribe of the Mescalero Reservation		
Dr. Karl Hoerig	Pascua Yaqui Tribe of Arizona		
Mr. Peter Yucupicio	Pascua Yaqui Tribe of Arizona		
The Honorable Julian Hernandez	Pascua Yaqui Tribe of Arizona		
Dr. Kurt Dongoske	Pueblo of Zuni		
The Honorable Arden L. Kucate	Pueblo of Zuni		
The Honorable Cordelia Hooee	Pueblo of Zuni		
Mr. Shane Anton	Salt River Pima-Maricopa Indian Community of the Salt		
	River Reservation, Arizona		
The Honorable Martin Harvier	Salt River Pima-Maricopa Indian Community of the Salt		
	River Reservation, Arizona		
The Honorable Terry Rambler	San Carlos Apache Tribe of the San Carlos Reservation,		
	Arizona		
The Honorable Tao Etpison	San Carlos Apache Tribe of the San Carlos Reservation,		
	Arizona		
Ms. Vernelda Grant	San Carlos Apache Tribe of the San Carlos Reservation,		
	Arizona		
Mr. Peter Steere	Tohono O'odham Nation		
The Honorable Verlon J. Jose	Tohono O'odham Nation		
The Honorable Carla L. Johnson	Tohono O'odham Nation		
The Honorable Calvin Johnson	Tonto Apache Tribe of Arizona		
The Honorable Charles Lopez	Tonto Apache Tribe of Arizona		
Ms. Jeri DeCola	Tonto Apache Tribe of Arizona		
The Honorable Kasey Velasquez	White Mountain Apache Tribe		
The Honorable Jerome Kasey, III	White Mountain Apache Tribe		
Mr. Mark Altaha	White Mountain Apache Tribe		
Mr. Vincent Randall	Yavapai-Apache Nation of the Camp Verde Indian		
	Reservation, Arizona		

Table 2.	Native American Tribes Mailing List
Name	Tribe
The Honorable Tanya Lewis	Yavapai-Apache Nation of the Camp Verde Indian
	Reservation, Arizona
The Honorable Ricardo Pacheco	Yavapai-Apache Nation of the Camp Verde Indian
	Reservation, Arizona
The Honorable Silvia Burley	California Valley Miwok Tribe, California
The Honorable Anjelica Paulk	California Valley Miwok Tribe, California
Ms. Mildred Burley	California Valley Miwok Tribe, California
The Honorable Marcus Cuero	Campo Band of Diegueno Mission Indians of the Campo
	Indian Reservation, California
Mr. Benjamin Dyche, Vice Chairman	Campo Band of Diegueno Mission Indians of the Campo
	Indian Reservation, California
Mr. Daniel Tsosie	Campo Band of Diegueno Mission Indians of the Campo Indian Reservation, California
The Honorable Glenn Lodge	Chemehuevi Indian Tribe of the Chemehuevi
	Reservation, California
Mr. Sheridan Silversmith	Chemehuevi Indian Tribe of the Chemehuevi
	Reservation, California
Mr. Ron Escobar	Chemehuevi Indian Tribe of the Chemehuevi
	Reservation, California
The Honorable Sherry Cordova	Cocopah Tribe, Arizona
The Honorable Neil White	Cocopah Tribe, Arizona
Mr. Frank Reece	Cocopah Tribe, Arizona
The Honorable Amelia Flores	Colorado River Indian Tribes of the Colorado River
	Indian Reservation, Arizona and California
The Honorable Dwight Lomayesva	Colorado River Indian Tribes of the Colorado River
	Indian Reservation, Arizona and California
Mr. Brian Etsitty	Colorado River Indian Tribes of the Colorado River
	Indian Reservation, Arizona and California
The Honorable Tim Williams	Fort Mojave Indian Tribe, Arizona
The Honorable Shane Lewis	Fort Mojave Indian Tribe, Arizona
Ms. Charlotte Knox	Fort Mojave Indian Tribe, Arizona
The Honorable Bernadine Jones	Havasupai Tribe, Arizona
The Honorable Armando Marshall	Havasupai Tribe, Arizona
The Honorable Duane Clark	Hualapai Tribe, Arizona
Mr. Ronald Quasula Sr	Hualapai Tribe, Arizona
Ms. Ka-Voka Jackson	Hualapai Tribe, Arizona
The Honorable Roland Maldonado	Kaibab Band of Paiute Indians, Utah
The Honorable Carmen M. Bradley	Kaibab Band of Paiute Indians, Utah
Mr. Daniel Bulletts	Kaibab Band of Paiute Indians, Utah
The Honorable Darwin Kaskaske	
	Kickapoo Tribe of Oklahoma, Oklahoma
The Honorable Marlon Frye	Kickapoo Tribe of Oklahoma, Oklahoma
Mr. Eddie Anico	Kickapoo Tribe of Oklahoma, Oklahoma
The Honorable Vickie Simmons	Moapa Band of Paiute Indians, Arizona, New Mexico, and Utah
The Honorable Kami Miller	Moapa Band of Paiute Indians, Arizona, New Mexico, and Utah
Mr. Darren Daboda	Moapa Band of Paiute Indians, Arizona, New Mexico, and Utah
The Honorable Buu Nygren	Navajo Nation, Arizona, New Mexico, Utah, and Colorado
The Honorable Richelle Montoya	Navajo Nation, Arizona, New Mexico, Utah, and Colorado

492nd Special Operations Wing Beddown at Davis-Monthan Air Force Base Environmental Impact Statement

Table 2.Native American Tribes Mailing List		
Name	Tribe	
Mr. Richard M. Begay	Navajo Nation, Arizona, New Mexico, Utah, and	
	Colorado	
The Honorable Corrina Bow	Paiute Indian Tribe of Utah, Utah	
The Honorable Tamra Borchardt-Slayton	Paiute Indian Tribe of Utah, Utah	
Ms. Autumn Gillard	Paiute Indian Tribe of Utah, Utah	
The Honorable Jordan D. Joaquin	Quechan Tribe of the Fort Yuma Indian Reservation, California and Arizona	
The Honorable Ina M. Hall	Quechan Tribe of the Fort Yuma Indian Reservation, California and Arizona	
Ms. H. Jill McCormick M.A.	Quechan Tribe of the Fort Yuma Indian Reservation,	
	California and Arizona	
President	San Juan Southern Paiute Tribe, Utah	
Vice-President	San Juan Southern Paiute Tribe, Utah	
Mr. Johnny Lehi Jr.	San Juan Southern Paiute Tribe, Utah	
The Honorable Manuel Heart	Ute Mountain Ute, Utah	
Mr. Terry Knight Sr.	Ute Mountain Ute, Utah	
Mr. Selwyn Whiteskunk	Ute Mountain Ute, Utah	
The Honorable Robert Ogo	Yavapai-Prescott Indian Tribe, Arizona	
Ms. Clissene Lewis	Yavapai-Prescott Indian Tribe, Arizona	
Ms. Linda Ogo	Yavapai-Prescott Indian Tribe, Arizona	

## 1.4 Tribal Responses

	LICHE TRIP	R E S	eceived from Tribal Admi -mailed <u>D8 01 24</u> canned <u>08 01 24</u>	n <u>05/17/84</u> W (m)/We date) n[/We date)	SAN CARLOS APACHE TRIBE Historic Preservation & Archaeology Department P.O. Box 0 San Carlos Arizona 85550 Tel. (928) 475-5797, apachevern@yahoo.com	
			Tribal Con	sultation Resp	onse Letter	
Date:	May 17, et Name:	2024 Scott C. M	fille		(520) 228-4035/Barbara.long.3@us.af.mil	
Compa		Departmer	nt of the Air Force - I			
Addres		3405 Sout	h Fifth Street Davis-N	Aonthan AFB, AZ 85	5707-3012 te 492 <sup>nd</sup> Special Operation Wing (492 SOW)	
Project	Project Name/#: Prepar Beddo		an Environmental Im	le 492 Special Operation wing (492 50 w)		
Door	Sir or Mada	am•				
Under	<b>Dear Sir or Madam:</b> Under Section 106 and 110 of the National Historic Preservation Act, we are replying to the above referenced project. Please see the appropriate marked circle, including the signatures of Vernelda Grant, Tribal Historic Preservation Officer (THPO), and the concurrence of the Chairman of the San Carlos Apache Tribe:					
0	• NO INTEREST/NO FURTHER CONSULTATION/NO FUTURE UPDATES We defer to the Tribe located nearest to the project area.					
CONCURRENCE WITH REPORT FINDINGS & THANK YOU						
<ul> <li>REQUEST ADDITIONAL INFORMATION         I require additional information in order to provide a finding of effect for this proposed undertaking, i.e.         Project description Map Photos X Other UNDAL forward to a frace-to frace         O NO EFFECT Weefing W/YOU Mgadding DMAB flagents         I have determined that there are no properties of religious and cultural significance to the San Carlos Apache         Tribe that are listed on the National Register within the area of potential effect or that the proposed project will         O no effect         O no e</li></ul>						
0	have no effe	ect on any suc	ch properties that may	be present.		
0	Properties of	of cultural and	religious significance	e within the area of e would be no advers	effect have been identified that are eligible for se effect as a result of the proposed project.	
0	I have ident for listing in	n the Nationa	es of cultural and reli l Register. I believe t ct the THPO for furth	he proposed project	ithin the area of potential effect that are eligible would cause an adverse effect on these	
We were taught traditionally not to disturb the natural world in a significant way, and that to do so may cause harm to oneself or one's family. Apache resources can be best protected by managing the land to be as natural as it was in pre-1870s settlement times. Please contact the THPO, if there is a change in any portion of the project, especially if Apache cultural resources are found at any phase of planning and construction. Thank you for contacting the San Carlos Apache Tribe, your time and effort is greatly appreciated. DIRECTOR/THPO: 						
CON	CURRENC		Huy Ka mbler, Tribal Chairmar	1	 Date	
		9				

je.	White Mountain Apache Tribe Office of Historic Preservation PO Box 1032 Fort Apache, AZ 85926 Ph: (928) 338-3033 Fax: (928) 338-6055	
To:	Scott C. Miles, Colonel, USAF Commander	
Date: Re:	June 06, 2024 492 <sup>nd</sup> Operations Wing Beddown at Davis-Monthan Air Force Base	
informa	nite Mountain Apache Tribe Historic Preservation Office appreciates receiving ution on the project dated; <u>May 09, 2024</u> . In regards to this, please refer to the ng statement(s) below.	
respond	you for allowing the White Mountain Apache tribe the opportunity to review and I to the above preparation of an EIS for the proposed 492 <sup>nd</sup> Operations Wing In at Davis-Monthan Air Force Base, Arizona.	
propose	se be advised, we have reviewed the information provided, we have determined the posed project plans will have " <i>No Adverse Effect</i> " to the tribe's traditional cultural urces and/or historic properties. No further comments at this point.	
-	you for the continued tribal engagement and consultation, and collaborations in ng and preserving places of cultural and historical importance.	
Sincere		
White N	Altaha Mountain Apache Tribe – THPO 2 Preservation Office	



THE COCOPAH INDIAN TRIBE Cultural Resource Department 14515 S. Veterans Drive Somerton, Arizona 85350 Telephone (928) 722-7523 guzmanj@cocopah.gov

October 3, 2024

Department of the Air Force 355<sup>th</sup> Wing 3405 S. Fifth Street Davis-Monthan AFB AZ 85707

Attention: Colonel Scott C. Mills

RE: Air Force Special Operations Command (AFSOC) Environmental Impact Statement

Dear: Colonel Mills,

On behalf of the Cocopah Indian Tribe, I would like to express our gratitude for your diligent consultation efforts regarding the Environmental Impact Statement on the Air Force Special Operations Command (AFSOC). It is greatly appreciated that the Department of the Air Force has reached out to the Cocopah Indian Tribe specifically to solicit our input and address concerns pertaining to cultural resource issues within the project scope.

After thorough consideration, the Cocopah Indian Tribe has decided to defer the decision-making process to the local tribes that stand to be directly impacted by this project. This decision stems from our belief in the importance of localized decision-making where the outcomes have direct implications on the involved communities. Nevertheless, we remain deeply invested in the progression of the Environmental Impact Statement on the Air Force Special Operations Command (AFSOC) and its potential effects on cultural resources.

However, should there be any inquiries or a need for further information, please do not hesitate to contact our Cultural Resource Department. We are committed to providing support and are prepared to address any future concerns or questions regarding this matter.

Sincerel José Guzmán

Cultural Resource Interim Manager

CCR # 083-24-002

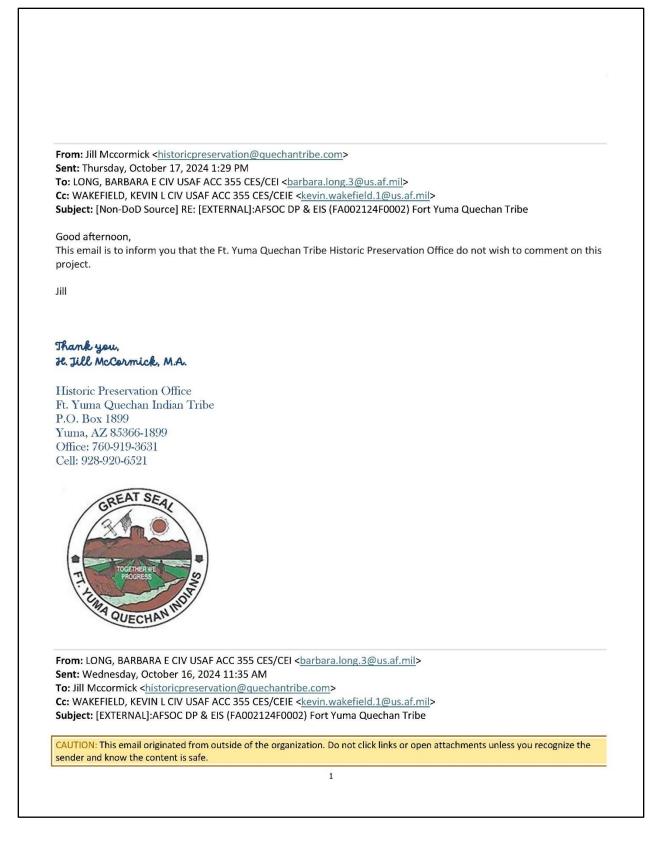
# CALIFORNIA VALLEY MIWOK TRIBE 14807 Avenida Central, La Grange CA 95329 Ph: (209) 931.4567 Website: http://www.californiavalleymiwok.us E-mail: office@cvmt.net October 7, 2024 Barbara Long, PMAES, DAFC Cultural / Natural Resources & NEPA Manager 355 CES/CEIE 3775 South Fifth Street Davis-Monthan AFB AZ 85707-3012 Email: Barbara.long.3@us.af.mil Re: United States Department of the Air Force (DAF) is preparing an EIS in accordance with NEPA to analyze the potential environmental consequences that could result from the beddown of the 492<sup>nd</sup> Special Operations Wing (492 SOW) at DMAFB, Arizona Dear Barbara, The California Valley Miwok Tribe is in receipt of a letter signed by the honorable Scott C. Mills, Colonel, USAF Commander, dated September 10, 2024. It is the understanding of the Tribe that the United States Department of the Air Force (DAF) is preparing an EIS in accordance with NEPA to analyze the potential environmental consequences that could result from the beddown of the 492<sup>nd</sup> Special Operations Wing (492 SOW) at DMAFB, Arizona. Due to the fact that the undertaking is in the state of Arizona and not in state of California, the California Valley Miwok Tribe has no comments or concerns with the United States Department of the Air Force (DAF) proposed /preparing of an EIS in accordance with NEPA to analyze the potential environmental consequences that could result from the beddown of the 492<sup>nd</sup> Special Operations Wing (492 SOW) at DMAFB, Arizona. Respectfully, Antin Buley

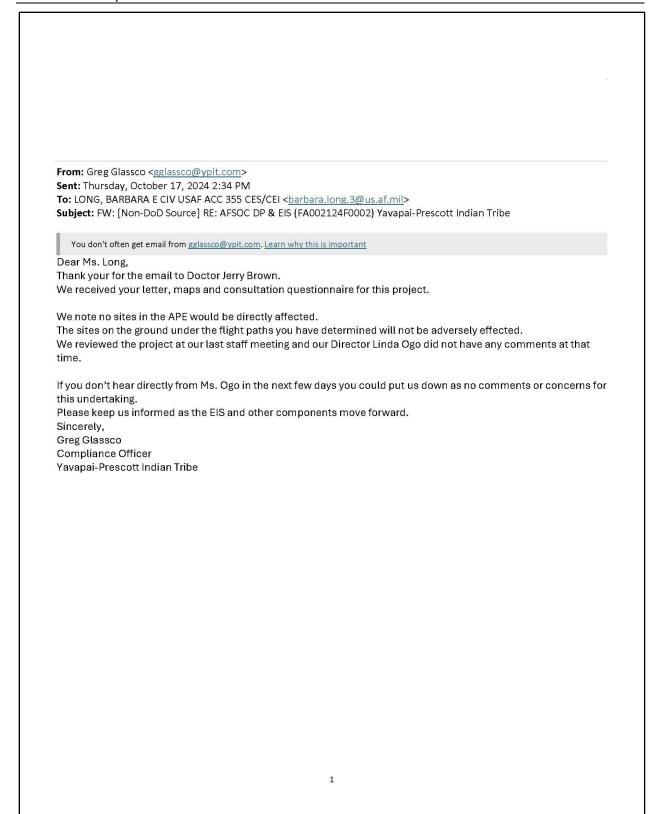
Silvia Burley, Chairperson

augeleen Paulk

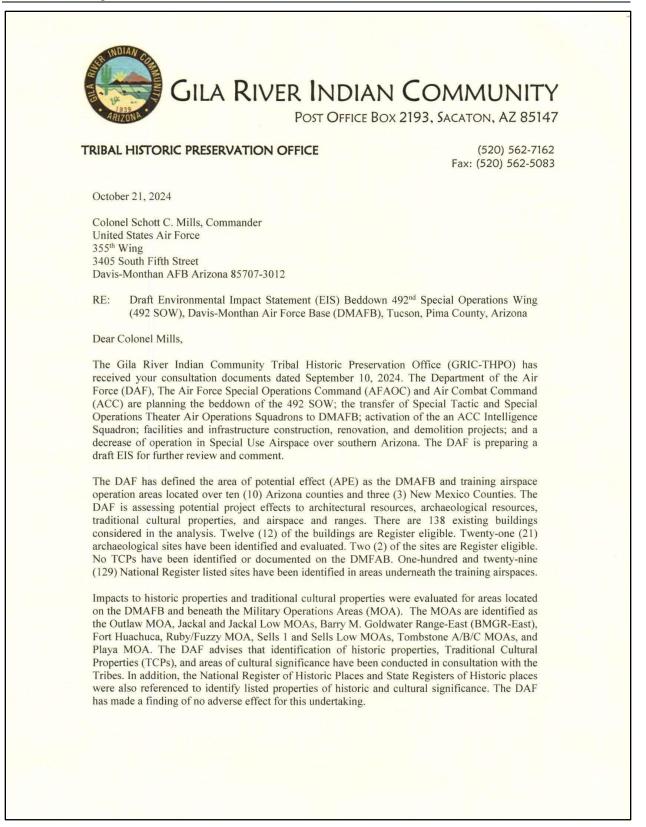
Anjelica Paulk, Vice Chairperson







A PRESE	White Mountain Apache Tribe Office of Historic Preservation PO Box 1032 Fort Apache, AZ 85926 Ph: (928) 338-3033 Fax: (928) 338-6055	
То:	Scott C. Mills, Colonel, USAF Commander	
Date:	October 17, 2024	
Re:	EIS for the potential bed-down of the 492 <sup>nd</sup> Special Operations Wing at DMAFB	
inform	he White Mountain Apache Tribe Historic Preservation Office appreciates receiving iformation on the project dated; <u>September 10, 2024</u> . In regards to this, please refer the following statement(s) below.	
respon and Sp ACC I	nk you for allowing the White Mountain Apache tribe the opportunity to review and bond to the above proposed beddown of the 492 SOW, the transfer of Special Tactic Special Operations Theatre Air Operations Squadrons to DMAFB, activation of an C Intelligence Squadron, and facilities and infrastructure construction, renovation, a nolition projects, on the DMAFB, in Pima County, Arizona.	
the pro heritag	be advised, we have reviewed the information provided, and we have determined bosed projects at DMAFB will have a " <i>No Adverse Effect</i> " to the tribe's cultural resources. We concur with the proposed projects, and further consultation for the d project is not necessary.	
	you for the continued tribal engagement and consultation, and collaborations in ting and preserving places of cultural and historical importance.	
Sincer	ely,	
	k Altaha	
Mar		



The GRIC-THPO concurs with a finding of no adverse effect. Adequately evaluating and assessing potential impacts to historic properties within this kind of aerial undertaking is difficult and imprecise. Direct adverse impacts to historic properties and TCPs are not likely to occur. The Register eligible buildings located on the DMAFB will not be affected by this undertaking.

The Sells, Ruby/Fuzzy, Tombstone A/B/C, Fort Huachuca, and BMGR-East air spaces are located within the consultation area of the Tohono O'Odham Nation (TON). We defer the TON as leads in the consultation process for these air spaces. The GRIC-THPO will continue to participate in the consultation for this undertaking. The project areas are within the ancestral lands of the Four Southern Tribes (Gila River Indian Community; Salt River Pima-Maricopa Indian Community; Ak-Chin Indian Community and the Tohono O'Odham Nation).

Thank you for consulting with the GRIC-THPO. If you have any questions please do not hesitate to contact our office at 520-562-7162.

Respectfully,

finfigme Welling

Reylynne Williams Interim Tribal Historic Preservation Officer Gila River Indian Community

	SECTION 106 CONSULTATION QUESTIONNAIRE
	Name: Proposed 492 SOW Beddown Environmental Impact Statement or Davis-Monthan Air Force Base
form or a	neck the appropriate response(s) from the list below and use the back of this additional sheets if you wish to make comments. You may also respond via Barbara.long.3@us.af.mil:
$\frac{\sqrt{We}}{We}$ We	have no traditional religious, cultural properties, or other interests that may be affecte oposed project and further consultation is not required.
	ere are or may be issues of concern associated with this proposed project and we e included as a Section 106 Consulting Party. We prefer:
	Meeting with the Air Force at a Tribal facility.
	Communicating with the Air Force by scheduled teleconference.
We involvem	want to continue to receive project information by mail and participate in the public ent process.
	designated contact for this proposed project:
Ka-	Voka Jackson, THPO Phone: 928-769-2223
Please pri	internail: <u>ka-voka. Jackson@hualapai-nsn.gov</u>
Signed: _	Voka Jackson, THPO Phone: <u>928-769-2723</u> internail: <u>ka-voka.jackson@hualapai-nsn.gov</u> <u>MM MM</u> Date: <u>10/22/2024</u>
	al comments or concerns may be written below or by separate attachment:
	Please mail response in provided postpaid envelope to:
	Colonel Scott C. Mills Commander 355th Fighter Wing 3405 S. Fifth St Davis-Monthan AFB AZ 85707
	Or, e-mail to: Barbara.long.3@us.af.mil

From: Karl Hoerig <<u>khoerig@pascuayaqui-nsn.gov</u>> Sent: Friday, October 25, 2024 3:18 PM To: LONG, BARBARA E CIV USAF ACC 355 CES/CEI <<u>barbara.long.3@us.af.mil</u>> Cc: WAKEFIELD, KEVIN L CIV USAF ACC 355 CES/CEIE <<u>kevin.wakefield.1@us.af.mil</u>> Subject: [Non-DoD Source] Re: 492 SOW Beddown Section 106 letters

Dear Barbara,

Yes, we have received communications relating to the 492nd SOW Beddown EIS. The PYT THPO concurs with USAF determination of "no historic properties affected" for the proposed construction activities on DMAFB.

We continue to have concerns regarding increased indirect effects to cultural resources located on or near the Ruby 1, Ruby 1/Fuzzy, and Tombstone A, B, and C Special Use Airspaces resulting from lower flight decks, supersonic flight, and use of chaff and flares.

With best regards, Karl

Karl A. Hoerig, Ph.D. Tribal Historic Preservation Officer Pascua Yaqui Tribe 5100 W. Calle Tetakusim, Room 130 Tucson, AZ 85757 (520) 883-5116 <u>karl.hoerig@pascuayaqui-nsn.gov</u>

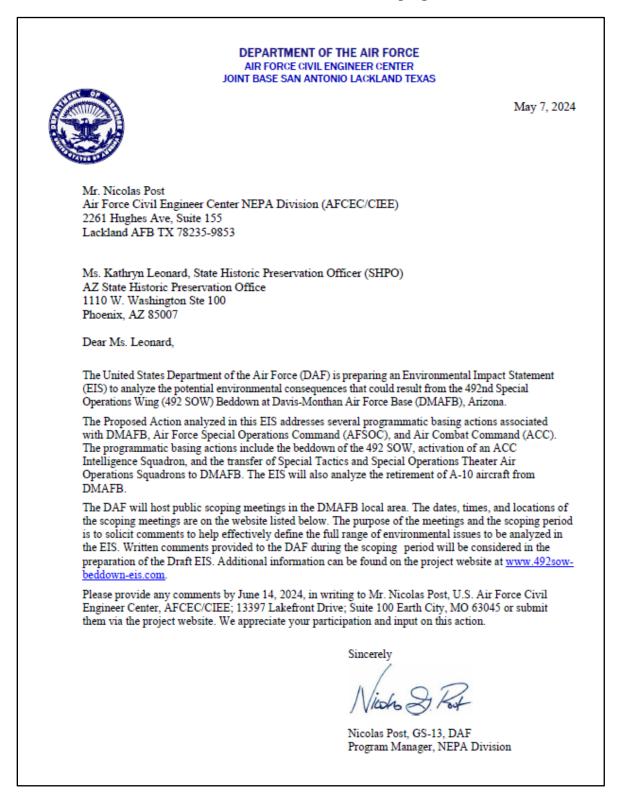
1

	SECTION 106 CONSULTATION QUESTIONNAIRE
	<b>ject Name</b> : Proposed 492 SOW Beddown Environmental Impact Statement 6) for Davis-Monthan Air Force Base
form	se check the appropriate response(s) from the list below and use the back of this a or additional sheets if you wish to make comments. You may also respond via ail to Barbara.long.3@us.af.mil:
by th	We have no traditional religious, cultural properties, or other interests that may be affected be proposed project and further consultation is not required.
<u>∕</u> wish	There are or may be issues of concern associated with this proposed project and we to be included as a Section 106 Consulting Party. We prefer:
	Meeting with the Air Force at a Tribal facility.
	Communicating with the Air Force by scheduled teleconference.
V invol	We want to continue to receive project information by mail and participate in the public lyement process.
Nam	e of designated contact for this proposed project:
٤	bdie Moose Anico Phone:
Pleas	se print email: Moose Anico a Gmail. com
	ed: <u>Illa Anico 26 Mail.com</u> Date: <u>oct</u> , 24, 2024
Addi _ <b>K</b>	itional comments or concerns may be written below or by separate attachment: icka Poo Tribe all in Near Douglas, Arizona
40. 4	d Sonora Mexico. Le Kickeloo tribe are
	Federally recognized tribe
	Federally recognized tribe Thank you Elli Moose Anico
	Please mail response in provided postpaid envelope to:
	Colonel Scott C. Mills Commander 355th Fighter Wing 3405 S. Fifth St Davis-Monthan AFB AZ 85707
	Or, e-mail to: Barbara.long.3@us.af.mil

## THIS PAGE INTENTIONALLY LEFT BLANK

### 2.0 STATE HISTORIC PRESERVATION OFFICER (SHPO) SCOPING LETTERS

### 2.1 Arizona State Historic Preservation Office Scoping Letter



DEPARTMENT OF THE AIR FORCE AIR FORCE CIVIL ENGINEER CENTER
JOINT BASE SAN ANTONIO LACKLAND TEXAS May 7, 2024
Mr. Nicolas Post Air Force Civil Engineer Center NEPA Division (AFCEC/CIEE) 2261 Hughes Ave, Suite 155 Lackland AFB TX 78235-9853
Mr. Jeff Pappas, State Historic Preservation Officer (SHPO) New Mexico State Historic Preservation Office Bataan Memorial Bldg., 407 Galisteo Street; Suite 236 Santa Fe, NM 87501
Dear Mr. Pappas, The United States Department of the Air Force (DAF) is preparing an Environmental Impact Statement (EIS) to analyze the potential environmental consequences that could result from the 492nd Special Operations Wing (492 SOW) Beddown at Davis-Monthan Air Force Base (DMAFB), Arizona.
The Proposed Action analyzed in this EIS addresses several programmatic basing actions associated with DMAFB, Air Force Special Operations Command (AFSOC), and Air Combat Command (ACC). The programmatic basing actions include the beddown of the 492 SOW, activation of an ACC Intelligence Squadron, and the transfer of Special Tactics and Special Operations Theater Air Operations Squadrons to DMAFB. The EIS will also analyze the retirement of A-10 aircraft from DMAFB.
The DAF will host public scoping meetings in the DMAFB local area. The dates, times, and locations of the scoping meetings are on the website listed below. The purpose of the meetings and the scoping period is to solicit comments to help effectively define the full range of environmental issues to be analyzed in the EIS. Written comments provided to the DAF during the scoping period will be considered in the preparation of the Draft EIS. Additional information can be found on the project website at <u>www.492sow-beddown-eis.com</u> .
Please provide any comments by June 14, 2024, in writing to Mr. Nicolas Post, U.S. Air Force Civil Engineer Center, AFCEC/CIEE; 13397 Lakefront Drive; Suite 100 Earth City, MO 63045 or submit them via the project website. We appreciate your participation and input on this action.
Nicoto D. Port
Nicolas Post, GS-13, DAF Program Manager, NEPA Division

## 2.2 New Mexico State Historic Preservation Office Scoping Letter

### 2.2.1 New Mexico State Historic Preservation Office Scoping Letter Response

	STATE OF NEW MEXICO ARTMENT OF CULTURAL AFFAIRS ISTORIC PRESERVATION DIVISION BATAAN MEMORIAL BUILDING 407 GALISTEO STREET, SUITE 236 SANTA FE, NEW MEXICO 87501 PHONE (505) 827-6320 FAX (505) 827-6338				
May 15, 2024					
Nicholas Post AFCEC/CIEE 2261 Hughes Ave, Suite 15: Lackland AFB, TX 78235-9					
RE: 492 SOW/DM beddown	n (HPD log 122487)				
Dear Mr. Post,	Dear Mr. Post,				
Air Force for giving the His EIS under development for	On behalf of the New Mexico State Historic Preservation Officer (SHPO), I want to thank the Air Force for giving the Historic Preservation Division (HPD) an opportunity to comment on the EIS under development for the proposed 492 SOW beddown at Davis Monthan Air Force Base (DM). I did a quick review of the public information boards for the public scoping meetings and have a few comments.				
development of austere airfi free ground or dismounted r ground facilities or extensiv Force develop and execute a National Historic Preservati	The SHPO is primarily interested in activities in the Tombstone B and C MOAs that include the development of austere airfields, helicopter landing zones, drop zones, personnel recovery and free ground or dismounted maneuver. In addition, if there are plans for the development of ground facilities or extensive ground maneuver in these MOAs, we recommend that the Air Force develop and execute a Programmatic Agreement, per 36 CFR 800.14, to complete the National Historic Preservation Act's Section 106 consultation (aka 54 USC 306108) in advance of the NEPA Record of Decision.				
If you have any questions or email me at <u>bob.estes@state</u>	comments, please feel free to call me directly at 505-827-4225 or <u>e.nm.us</u> .				
Sincerely,					
Bob Estes Ph.D.					

Historic preservation Specialist/Archaeology

## THIS PAGE INTENTIONALLY LEFT BLANK

## 3.0 STATE HISTORIC PRESERVATION OFFICER (SHPO) SECTION 106 LETTERS

### 3.1 Arizona State Historic Preservation Office Section 106 Letter



DEPARTMENT OF THE AIR FORCE 355th FIGHTER WING DAVIS-MONTHAN AIR FORCE BASE, ARIZONA

Colonel Scott C. Mills Commander 355th Fighter Wing 3405 S. Fifth Street Davis-Monthan AFB AZ 85707

Kathryn Leonard State Historic Preservation Officer 1110 W. Washington Street Suite 100 Phoenix AZ 85007

#### Dear Ms. Leonard

The purpose of this letter is to invite your office to participate in consultation with Davis-Monthan Air Force Base (DMAFB) pursuant to Section 106 of the National Historic Preservation Act (NHPA).<sup>1</sup>

The United States Department of the Air Force (DAF) is preparing an Environmental Impact Statement (EIS) to analyze the potential environmental consequences that could result from the beddown of the 492nd Special Operations Wing (492 SOW) at DMAFB, Arizona (see Attachment 1).

The Proposed Action analyzed in the EIS addresses several actions associated with Air Force Special Operations Command (AFSOC) and Air Combat Command (ACC) occurring on DMAFB. The actions include the beddown of the 492 SOW; the transfer of Special Tactics and Special Operations Theater Air Operations Squadrons to DMAFB; activation of an ACC Intelligence Squadron; and facilities and infrastructure construction, renovation, and demolition projects (i.e., Phase 1). In addition, the EIS will analyze Phase 2 of the A-10 retirement from DMAFB, which would result in a net decrease of operations in the Special Use Airspace (SUA) over southern Arizona and southwestern New Mexico. The EIS analysis will include "interim conditions," defined as the timeframe between the Phase 1 and Phase 2 A-10 retirements, along with alternatives to the Proposed Action including the No Action Alternative. Additional information about the Proposed Action can be found on the project website, <u>http://www.492sowbeddown-eis.com</u>.

The Area of Potential Effect (APE) is defined as the areas of ground disturbance (approximately 50 meters) around each location associated with construction, demolition, and renovation at DMAFB and the primary ranges and airspaces that would be used by AFSOC pilots (see Attachments 2, 3, and 4). The DAF does not know of any properties of religious and cultural significance within the APE. The DAF has invited tribal nations associated with DMAFB and the subject SUA to consult on this undertaking.

Implementation of the proposed 492 SOW Beddown and transfer of ACC IS personnel would include the construction of 9 new facilities, demolition of 2 buildings, and 28 renovation projects. All buildings within the physical APE have been recorded and evaluated for National Register of Historic Places (NRHP) eligibility, none of which are eligible. There are 12 NRHPeligible buildings within the visual APE (approximately 800 meters) of one building with proposed renovations. These 12 buildings are covered under the Advisory Council on Historic Preservation Program Comment for World War II and Cold War Era Army Ammunition Production Facilities and Plants. None of the facilities proposed for renovation, modification, or demolition under the Proposed Action are eligible or potentially eligible for listing in the NRHP. Additionally, no impacts to archaeological resources would be anticipated to result from implementation of the Proposed Action. All areas of the installation proposed for construction have been disturbed by previous construction or have been inventoried for archaeological resources. There are no NRHP-eligible archaeological sites within the physical APE.

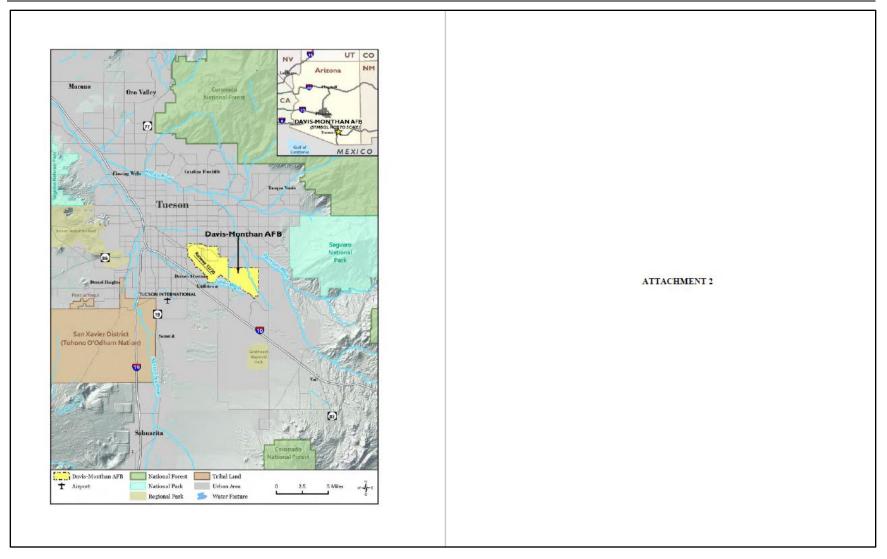
Under the Proposed Action Alternative, as compared to interim conditions, there would be a net annual decrease of 8,828 operations in the airspace and ranges proposed for use once the A-10 aircraft are retired and the 492 SOW is fully operational. Compared to interim conditions, munitions use within Barry M. Goldwater Range would be reduced by 768,185 rounds per year and the use of defensive countermeasures (chaff and flares) would decrease by 45,680 per year. The reduction in aircraft operations, munitions, and countermeasure use would reduce the amount of noise occurring below the airspace proposed for use and on existing ranges. However, when compared to the No Action Alternative, the noise reductions would be less than what would occur compared to interim conditions.

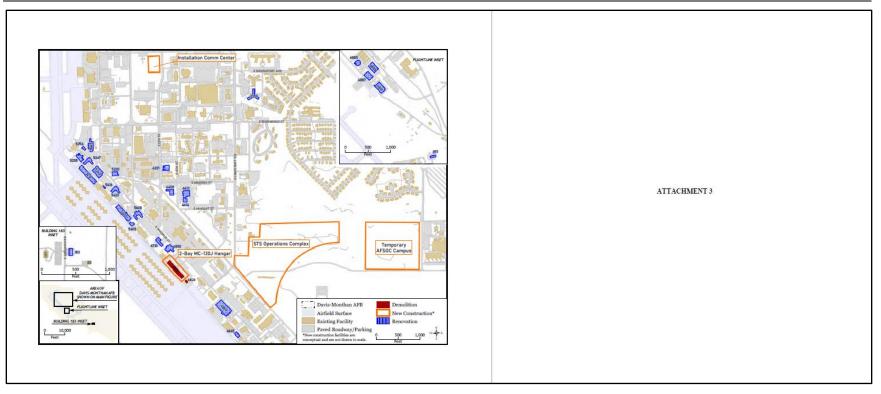
DMAFB has determined that implementation of the undertaking would have no adverse effect on historical properties. Based on the areas and facilities identified on Attachments 2 and 4 and the lack of archeological sites, DMAFB has determined there are no historic properties affected within the portion of the APE located at DMAFB. A number of NRHP eligible properties exist in the portion of the APE beneath the existing airspace (Attachment 3). DMAFB has made a determination that no adverse effects would occur to historic properties in this portion of the APE. The finding of no adverse effects has been made based on the reduction in operations, munition usage, and noise levels previously described. We request your concurrence on these determinations. If we do not hear from you within 30 days after you receive this letter, we will assume that you concur with the finding of no historic properties affected determination. We intend to notify your agency when the Draft EIS is available and welcome comments and input at that time as well. Please inform us if someone else within your agency other than you should receive such notifications.

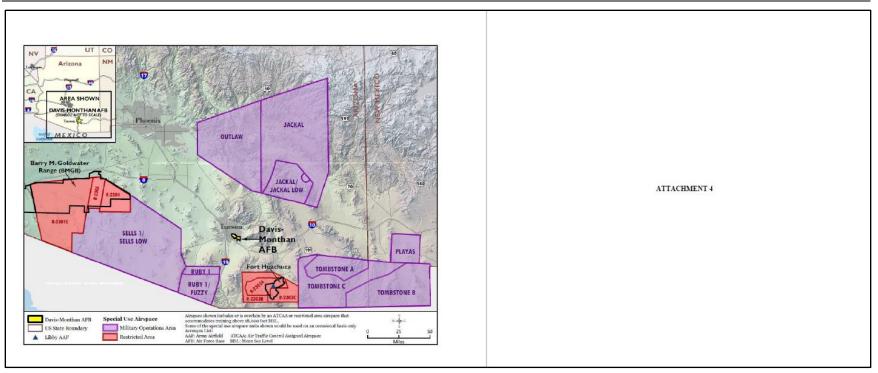
For questions or comments, please contact Ms. Barbara Long, DMAFB, Cultural Resources and NEPA Manager, via email at <u>Barbara.long 3@us.af.mil</u> or by phone at (520) 228-4035.

<sup>1</sup> Title 54 United States Code Section 306108, as implemented by Title 36 Code of Federal Regulations Part 800.

	3 Sincerely	
	BREWSTER.CHRISTOP	
	Christopher L. Brewster, P.E., GS-14, DAFC Flight Chief, Installation Management	
Attachments: 1. Regional Location Map – Davis-Monthan AFF 2. APE Davis-Monthan AFB 3. Davis-Monthan AFB Airspace APE 4. NRHP Status of Buildings Proposed for Renov	3	
		ATTACHMENT 1







Bldg. No.	Description/Proposed Action Alternative	Date Built	NRHP Status
183	Administrative/Maintenance Facility	1956	Not Eligible
257	Crash Damaged or Disabled Aircraft Recovery Overflow Storage	2006	Not Eligible
2350	Convert to Headquarters Building	1968	Not Eligible
4201	Convert to Administrative Building	1953	Not Eligible
4400	Convert to Squadron Operations Facility	2009	Not Eligible
4413	Convert to Simulator Facility	1981	Not Eligible
4414	Convert to Simulator Facility	1972	Not Eligible
4710	Aerospace Ground Equipment Maintenance and Storage	1992	Not Eligible
4800	Squadron Operations	1953	Not Eligible
4809	Demolish for 2-Bay Hangar/AMU	1971	Not Eligible
4826	Demolish for 2-Bay Hangar/AMU	1988	Not Eligible
4845	Renovate for Interim Crash Damaged or Disabled Aircraft Recovery Storage	1995	Not Eligible
4859	Renovate for a Small Arms Vault	n/a	Not Eligible
4884	Renovate for Aerospace Ground Equipment	n/a	Not Eligible
4885	Renovate for Storage	2013	Not Eligible
4887	Refurbish for Wash Rack	2018	Not Eligible
4889	Mobility Readiness Spares Package and Classified Storage Vault	2014	Not Eligible
4891	Refurbish to Fuel Cell Facility	2015	Not Eligible
5045	Refurbish Aircraft Structural Repair	1960	Not Eligible
5230	Refurbish for Engine Shop	2005	Not Eligible
5245	Refurbish for Maintenance Backshops	1970	Not Eligible
5247	Convert to Squadron Operations	1953	Not Eligible
5251	Convert to Hangar/Maintenance Facility	1971	Not Eligible
5254	Interim Fiberglass Repair	1992	Not Eligible
5255	Addition/Alteration for Corrosion Control	1958	Not Eligible
5416	Wash Rack	2006	Not Eligible
5420	Renovate for ACC	1953	Not Eligible
5430	Weapons Load Training	1984	Not Eligible
5600	Convert to Squadron Operations Facility	1953	Not Eligible
5605	Aircraft Parts Storage and Decentralized Materials Support	1966	Not Eligible

### NRHP Status of Buildings Proposed for Renovation, Modification, or Demolition

*Key:* 492 SOW = 492nd Special Operations Wing; AMU = Aircraft Maintenance Unit; Bldg. No. = Building Number; n/a = construction date not available; NRHP = National Register of Historic Places.

**DAVIS-MONTHAN AIR FORCE BASE, ARIZONA** 

## 3.1.1 Arizona State Historic Preservation Office Section 106 Concurrence Letter



SHPO-2024-0451 (176831) Rec: 09-04-24 DEPARTMENT OF THE AIR FORCE 355TH FIGHTER WING

Colonel Scott C. Mills Commander 355th Fighter Wing 3405 S. Fifth Street Davis-Monthan AFB AZ 85707

Kathryn Leonard State Historic Preservation Officer 1110 W. Washington Street Suite 100 Phoenix AZ 85007

#### Dear Ms. Leonard

The purpose of this letter is to invite your office to participate in consultation with Davis-Monthan Air Force Base (DMAFB) pursuant to Section 106 of the *National Historic Preservation Act* (NHPA).<sup>1</sup>

The United States Department of the Air Force (DAF) is preparing an Environmental Impact Statement (EIS) to analyze the potential environmental consequences that could result from the beddown of the 492nd Special Operations Wing (492 SOW) at DMAFB, Arizona (see Attachment 1).

The Proposed Action analyzed in the EIS addresses several actions associated with Air Force Special Operations Command (AFSOC) and Air Combat Command (ACC) occurring on DMAFB. The actions include the beddown of the 492 SOW; the transfer of Special Tactics and Special Operations Theater Air Operations Squadrons to DMAFB; activation of an ACC Intelligence Squadron; and facilities and infrastructure construction, renovation, and demolition projects (i.e., Phase 1). In addition, the EIS will analyze Phase 2 of the A-10 retirement from DMAFB, which would result in a net decrease of operations in the Special Use Airspace (SUA) over southern Arizona and southwestern New Mexico. The EIS analysis will include "interim conditions," defined as the timeframe between the Phase 1 and Phase 2 A-10 retirements, along with alternatives to the Proposed Action including the No Action Alternative. Additional information about the Proposed Action can be found on the project website, <u>http://www.492sowbeddown-eis.com</u>.

The Area of Potential Effect (APE) is defined as the areas of ground disturbance (approximately 50 meters) around each location associated with construction, demolition, and renovation at DMAFB and the primary ranges and airspaces that would be used by AFSOC pilots (see Attachments 2, 3, and 4). The DAF does not know of any properties of religious and

<sup>1</sup> Title 54 United States Code Section 306108, as implemented by Title 36 Code of Federal Regulations Part 800.

cultural significance within the APE. The DAF has invited tribal nations associated with DMAFB and the subject SUA to consult on this undertaking.

Implementation of the proposed 492 SOW Beddown and transfer of ACC IS personnel would include the construction of 9 new facilities, demolition of 2 buildings, and 28 renovation projects. All buildings within the physical APE have been recorded and evaluated for National Register of Historic Places (NRHP) eligibility, none of which are eligible. There are 12 NRHPeligible buildings within the visual APE (approximately 800 meters) of one building with proposed renovations. These 12 buildings are covered under the Advisory Council on Historic Preservation Program Comment for World War II and Cold War Era Army Ammunition Production Facilities and Plants. None of the facilities proposed for renovation, modification, or demolition under the Proposed Action are eligible or potentially eligible for listing in the NRHP. Additionally, no impacts to archaeological resources would be anticipated to result from implementation of the Proposed Action. All areas of the installation proposed for construction have been inventoried for archaeological resources. There are no NRHP-eligible archaeological sites within the physical APE.

Under the Proposed Action Alternative, as compared to interim conditions, there would be a net annual decrease of 8,828 operations in the airspace and ranges proposed for use once the A-10 aircraft are retired and the 492 SOW is fully operational. Compared to interim conditions, munitions use within Barry M. Goldwater Range would be reduced by 768,185 rounds per year and the use of defensive countermeasures (chaff and flares) would decrease by 45,680 per year. The reduction in aircraft operations, munitions, and countermeasure use would reduce the amount of noise occurring below the airspace proposed for use and on existing ranges. However, when compared to the No Action Alternative, the noise reductions would be less than what would occur compared to interim conditions.

DMAFB has determined that implementation of the undertaking would have no adverse effect on historical properties. Based on the areas and facilities identified on Attachments 2 and 4 and the lack of archeological sites, DMAFB has determined there are no historic properties affected within the portion of the APE located at DMAFB. A number of NRHP eligible properties exist in the portion of the APE beneath the existing airspace (Attachment 3). DMAFB has made a determination that no adverse effects would occur to historic properties in this portion of the APE. The finding of no adverse effects has been made based on the reduction in operations, munition usage, and noise levels previously described. We request your concurrence on these determinations. If we do not hear from you within 30 days after you receive this letter, we will assume that you concur with the finding of no historic properties affected determination. We intend to notify your agency when the Draft EIS is available and welcome comments and input at that time as well. Please inform us if someone else within your agency other than you should receive such notifications.

For questions or comments, please contact Ms. Barbara Long, DMAFB, Cultural Resources and NEPA Manager, via email at <u>Barbara long 3@us.af.mil</u> or by phone at (520) 228-4035.

3

Sincerely

BREWSTER.CHRISTOP Digitally signed by BREWSTER.CHRISTOPHERL.1387925305 Date: 2024.09.04 10:30:08 -07:00

Christopher L. Brewster, P.E., GS-14, DAFC Flight Chief, Installation Management

Attachments:

- 1. Regional Location Map Davis-Monthan AFB
- 2. APE Davis-Monthan AFB
- 3. Davis-Monthan AFB Airspace APE
- 4. NRHP Status of Buildings Proposed for Renovation, Modification, or Demolition

Thank you for providing the additional information regarding the previous archaeological survey conducted by Statistical Research, Inc. (2017) at DFMB. SHPO concurs with the finding of "No Adverse Effect" for the proposed undertaking.

Erin Davis Archaeological Compliance Specialist Arizona State Historic Preservation Office October 8, 2024

### 3.2 New Mexico State Historic Preservation Office Section 106 Letter



DEPARTMENT OF THE AIR FORCE 355th FIGHTER WING DAVIS-MONTHAN AIR FORCE BASE, ARIZONA

Colonel Scott C. Mills Commander 355th Fighter Wing 3405 S. Fifth Street Davis-Monthan AFB AZ 85707

Michelle Ensey State Archaeologist State Historic Preservation Officer New Mexico Historic Preservation Division Bataan Memorial Building 407 Galisteo Street Suite 236 Santa Fe NM 87501

#### Dear Ms. Ensey

The purpose of this letter is to invite your office to participate in consultation with Davis-Monthan Air Force Base (DMAFB) pursuant to Section 106 of the National Historic Preservation Act (NHPA).<sup>1</sup>

The United States Department of the Air Force (DAF) is preparing an Environmental Impact Statement (EIS) to analyze the potential environmental consequences that could result from the beddown of the 492nd Special Operations Wing (492 SOW) at DMAFB, Arizona (see Attachment 1).

The Proposed Action analyzed in the EIS addresses several actions associated with Air Force Special Operations Command (AFSOC) and Air Combat Command (ACC) occurring on DMAFB. The actions include the beddown of the 492 SOW; the transfer of Special Tactics and Special Operations Theater Air Operations Squadrons to DMAFB; activation of an ACC Intelligence Squadron; and facilities and infrastructure construction, renovation, and demolition projects (i.e., Phase 1). In addition, the EIS will analyze Phase 2 of the A-10 retirement from DMAFB, which would result in a net decrease of operations in the Special Use Airspace (SUA) over southern Arizona and southwestern New Mexico. The EIS analysis will include "interim conditions," defined as the timeframe between the Phase 1 and Phase 2 A-10 retirements, along with alternatives to the Proposed Action including the No Action Alternative. Additional information about the Proposed Action can be found on the project website, <u>http://www.492sowbeddown-eis.com</u>.

The Area of Potential Effect (APE) is defined as the areas of ground disturbance (approximately 50 meters) around each location associated with construction, demolition, and renovation at DMAFB and the primary ranges and airspaces that would be used by AFSOC

<sup>1</sup> Title 54 United States Code Section 306108, as implemented by Title 36 Code of Federal Regulations Part 800.

pilots (see Attachments 2 and 3). The DAF does not know of any properties of religious and cultural significance within the APE. The DAF has invited tribal nations associated with DMAFB and the subject SUA to consult on this undertaking.

Under the Proposed Action Alternative, as compared to interim conditions, there would be a net annual decrease of 8,828 operations in the airspace and ranges proposed for use once the A-10 aircraft are retired and the 492 SOW is fully operational. Compared to interim conditions, munitions use within Barry M. Goldwater Range would be reduced by 768,185 rounds per year and the use of defensive countermeasures (chaff and flares) would decrease by 45,680 per year. The reduction in aircraft operations, munitions, and countermeasure use would reduce the amount of noise occurring below the airspace proposed for use and on existing ranges. However, when compared to the No Action Alternative, the noise reductions would be less than what would occur compared to interim conditions.

DMAFB has determined that implementation of the undertaking would have no adverse effect on historical properties. Based on the areas and facilities identified on Attachments 2 and 4 and the lack of archeological sites, DMAFB has determined there are no historic properties affected within the portion of the APE located at DMAFB. A number of NRHP eligible properties exist in the portion of the APE beneath the existing airspace (Attachment 3). DMAFB has made a determination that no adverse effects would occur to historic properties in this portion of the APE. The finding of no adverse effects has been made based on the reduction in operations, munition usage, and noise levels previously described. We request your concurrence on these determinations. If we do not hear from you within 30 days after you receive this letter, we will assume that you concur with the finding of no historic properties affected determination. We intend to notify your agency when the Draft EIS is available and welcome comments and input at that time as well. Please inform us if someone else within your agency other than you should receive such notifications.

For questions or comments, please contact Ms. Barbara Long, DMAFB, Cultural Resources and NEPA Manager, via email at <u>Barbara.long.3@us.af.mil</u> or by phone at (520) 228-4035.

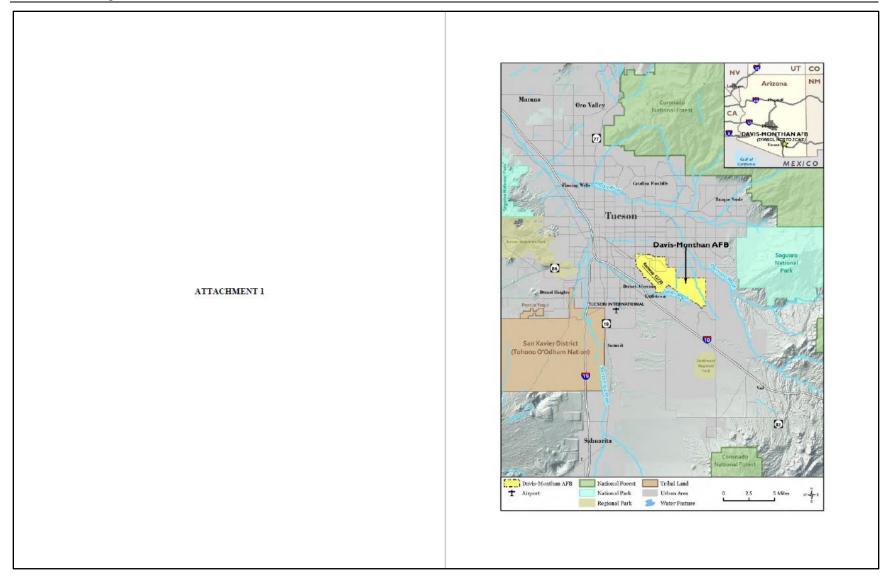
#### Sincerely

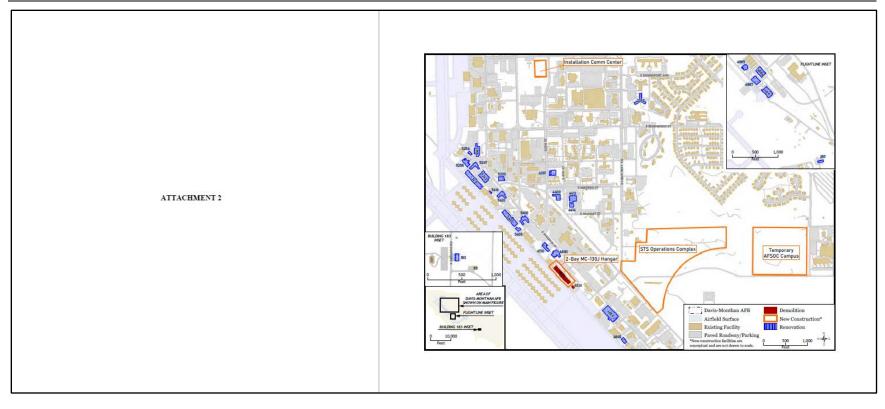
BREWSTER.CHRISTOPHER.L BREWSTER.CHRISTOPHER.L 1387925305 Date: 2024.09.04 10:28:36 -0700'

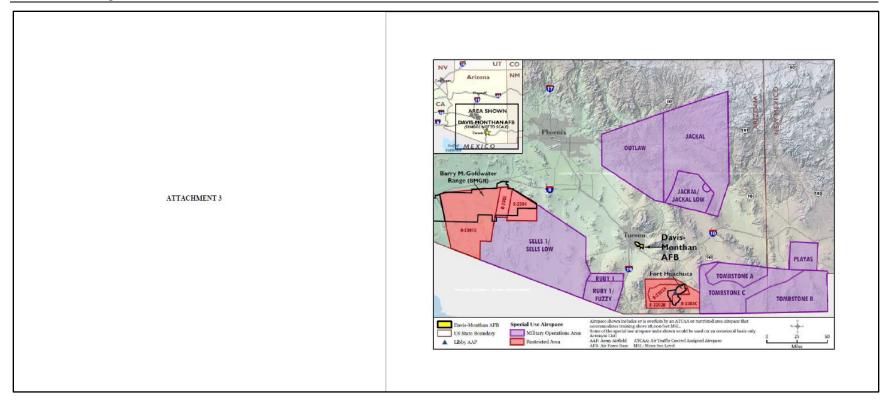
Christopher L. Brewster, P.E., GS-14, DAFC Flight Chief, Installation Management

#### Attachments:

- 1. Regional Location Map Davis-Monthan AFB
- 2. APE Davis-Monthan AFB
- 3. Davis-Monthan AFB Airspace APE







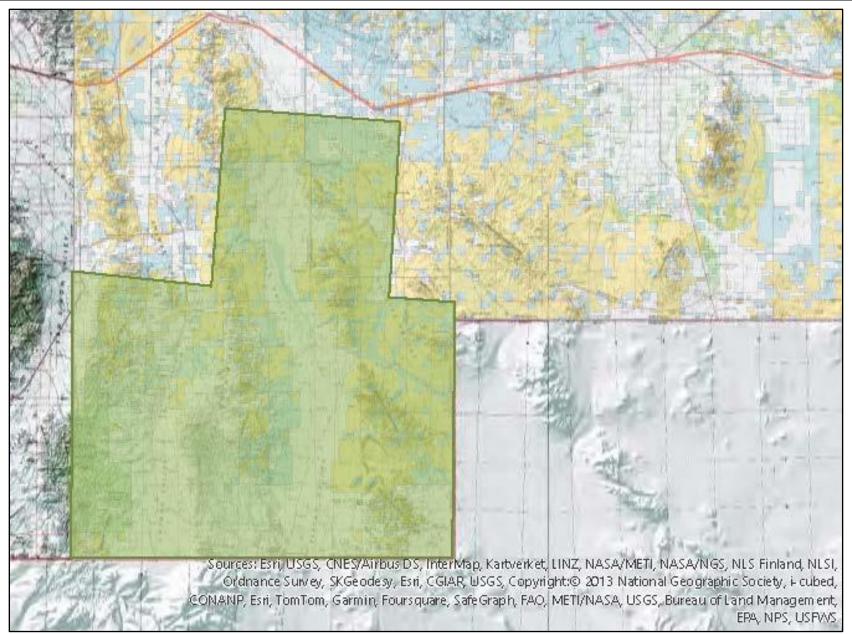
## 3.2.1 New Mexico State Historic Preservation Office Section 106 Response Letter

September 30, 2024         STATE OF NEW MEXICO       DEPARTMENT OF CULTURAL AFFAIRS       DEPARTMENT        DEPARTMENT       DEPARTMENT <th></th> <th>Assessment of Effects I note that DMAFB requests a finding of no adverse effect to historic properties based on the NOI. Again, the NOI provides no information concerning the activities that will take place in the MOAs, which need to complete consultation on the assessment of effects. So, The New Mexico SHPO does not concur with the finding of no adverse effect to historic properties for the following reasons. This concludes HSPO comments on the NOI. We are looking forward to working with the DAF to advance and conclude the Section 106 consultation for this important undertaking. If you have any questions, please contact me at 505-827-4225 or email</th>		Assessment of Effects I note that DMAFB requests a finding of no adverse effect to historic properties based on the NOI. Again, the NOI provides no information concerning the activities that will take place in the MOAs, which need to complete consultation on the assessment of effects. So, The New Mexico SHPO does not concur with the finding of no adverse effect to historic properties for the following reasons. This concludes HSPO comments on the NOI. We are looking forward to working with the DAF to advance and conclude the Section 106 consultation for this important undertaking. If you have any questions, please contact me at 505-827-4225 or email
Mr. Christopher Brewster Flight Chief, Installation Manager 355 Civil Engineer Squadron 3775 S. Fifth Street Davis Monthan Air Force Base, AZ 85707		me at bob.estes@dca.nm.gov. Best regards, .
Re: DMAFB_AZ_ 492 SOW Beddown (HPD log 123310)		John R. (Bob) Estes Ph.D.
Mr. Brewster:		
I want to thank you for providing The Department of Air Forces' (DAF) Notice of Intent to (NOI) develop an Environmental Impact Statement (EIS) for the proposed beddown of the 492 Special Operations Wing at Davis-Monthan Air Force Base in Tucson (HPD log 122310). I have a few comments on the NOI, the Section 106 consultation process and the finding of effects. Identification and Evaluation of Historic Properties Per 36 CFR 800.4 Identification of Historic Properties and our previous comment (HPD log 122830); the NOI does not provide adequate information on the presence of historic properties within New Mexico and the Playas and Tombstone Military Operation Areas (MOAs). This information is needed to comply with the DAFs' Section 106 responsibilities as described in 36 CFR 800 Protection of Historic Properties. Without it we cannot reasonably consider the undertaking's potential effects on historic properties. The DAF needs to include in the Section 106 consultation, and summarize in the DEIS, an inventory of previous investigations to identify and evaluate historic properties in each APE and information the properties that are eligible or unevaluated for listing in the NRHP. Please note that the DEIS should not disclose the information about the location, character, or ownership of historic properties per 36 CFR 800.11(c)(1). This data can be accessed in the New Mexico Cultural Resource Information System (NMCRIS) by an agency or qualified contractor possessing a current User's Agreement with the Archaeological Records Management Section (ARMS) and compatible GIS software. Alternatively, the DAF can contact ARMS for assistance with this work.	HPD log 122380 - applies to the RSOP EIS	

Г


# 3.2.2 New Mexico Cultural Resource Information System Database Search Results

AFCEC/CIEE <nicolas.post@us.af.mil>; Tutterow, Br [US-US] <christopher.m.wildt@leidos.com>; Da</christopher.m.wildt@leidos.com></nicolas.post@us.af.mil>		Wildt, Chris M. 1>
Good Afternoon Bob and Michelle,		
	on 15 November 2024, you had requested that we proposed for use in New Mexico by the OA-1K and pecial Operations Wing (SOW) Beddown EIS.	
nformation System (NMCRIS) using the boundar including a 0.5 kilometer buffer area as the Area	dos completed a search of the New Mexico Cultura ry of the Tombstone and Playas Military Operations of Potential Effect (APE). The attached pdf map ide rovides a summary of the data contained in the atta ra.	Areas (MOAs) ntifies the APE
Total Number of Historic Cultural Properties		1
Inventory (HCPI) Properties:	26	
Total Number of NRHP Eligible HCPI Properties:	5	-
Total Number of Unevaluated HCPI Properties:	21	-
Total Number of State Register (SR) Properties:	2	4
Total Number of Archaeological Sites:	548	4
Total Number of NRHP Evaluated Archaeological Sites:	141	
Total Number of NRHP Unevaluated Archaeological Sites:	407	
Total Number of NRHP Eligible Archaeological Sites:	69	
Total Number of NRHP Ineligible Archaeological		
Sites:	72	
occur to historic properties in the APE associate	hed information and concurrence with the propose operties within the APE.	
Respectfully,		
Barbara Long, PMAES, DAFC Cultural/Natural Resources & NEPA Manager 355 CES/CEIE 3775 South Fifth Street Davis-Monthan AFB AZ 85707-3012 Email: <u>barbara.long.3@us.af.mil</u> Comm: 520-228-4035		
"To be a friend of nature, you have to commun You have to understand the voice of nature." `(.	icate with nature. Farina,2014) 1	



MathemateringMathem	5MPrefi		LA_NumbbCritA1					EvalDate	Ineligible
displane for bit is a set is a s		Animas Phase Sites in Hidalgo County	593 No						
NoteNo		Animas Phase Sites in Hidalgo County, Pendleton Ruin		No	No	Yes	Yes		
	site		2758						
Image: A set of the s			29348						
Math orName of the second			29349						
And a set of the se		Pinnarle Cave							
<ul> <li>Herein the set of th</li></ul>	Site		5693						
dist         control         control <thcontrol< th=""> <thc></thc></thcontrol<>			5695 5696						
MatrixMatri			5700						
dimMatrix </td <td></td> <td>Animas Phase Sites in Hidalgo County, Clanton Draw Site, Clanton Draw/Gray Ranch 7-9</td> <td></td> <td>No</td> <td>No</td> <td>Yes</td> <td>Yes</td> <td></td> <td></td>		Animas Phase Sites in Hidalgo County, Clanton Draw Site, Clanton Draw/Gray Ranch 7-9		No	No	Yes	Yes		
MathemNon-	site	Animas Phase Sites in Hidalgo County, Box Canyon Site	4980 No						
Horiz         Note         Note <t< td=""><td>site</td><td></td><td>5690</td><td></td><td></td><td></td><td></td><td></td><td></td></t<>	site		5690						
MathemMathm									
NormalNormal ControlNormal ControlNormal ControlNormal 	site		5697						
distNoteNo		Animas Phase Sites in Hidalgo County, Sycamore Well Site		No	No	Yes	Yes		
Here for AugeboardState StateState <b< td=""><td>site</td><td></td><td>5701</td><td></td><td></td><td></td><td></td><td></td><td></td></b<>	site		5701						
MatrixNormalization		Picture Cave							
Image Parties in straign County, nerve Weil Set (Main)ILEE INILEE INNo.	ite	Angry Owl Cave	5705						
MatrixMatri		Animas Phase Sites in Hidalgo County, Joyce Well Site (SAR)		No	No	Yes	Yes		
Sine1001	ite	COWBOY SITE	12129						
distHorizonH	site		13200						
def12313313413	site		13201						
distHorizonHo									
dist120212									
distHordHo	site		13206						
sin1300130000013011301001<									
shi bit <br< td=""><td>site</td><td></td><td>13209</td><td></td><td></td><td></td><td></td><td></td><td></td></br<>	site		13209						
with the set of t									
NoteNo									
Note1045300111 </td <td></td> <td></td> <td></td> <td></td> <td></td> <td></td> <td></td> <td></td> <td></td>									
image Abses Sites in Mid-kigo County, Culteron Ruin1100 /mo100 /moNo	site		20141 No	No	No	Yes	Yes	2002-02-07 0:00:00	D
SiteSiteNo	site	Animas Phase Sites in Hidalgo County, Culberson Ruin	31050 No	No	No	Yes	Yes		
SinceJacks have Jacks have SinceNo.<				No	No	No	Unknown	2006-05-30 0:00:00	0 1
SiteJampa <b< td=""><td>site</td><td></td><td>34394 No</td><td>No</td><td>No</td><td>Yes</td><td>Yes</td><td>2006-05-30 0:00:00</td><td>D</td></b<>	site		34394 No	No	No	Yes	Yes	2006-05-30 0:00:00	D
site1400140012252212252212252212252212252212252212252212252212252212252212252212252212252212252212252212252212252212252212252212252221225222122522212252221225222 </td <td></td> <td></td> <td></td> <td></td> <td></td> <td></td> <td></td> <td></td> <td></td>									
SileSi	site		34908						
siteSystem<									
siteSi									
Nie17651765Sie190319031903Sie190419041904Sie									
siteJACSSite1945Site1904									
siteJondJondJondNo <t< td=""><td>site</td><td></td><td>37665</td><td></td><td></td><td></td><td></td><td></td><td></td></t<>	site		37665						
SileJordan MarkNo <td></td> <td></td> <td></td> <td></td> <td></td> <td></td> <td></td> <td></td> <td></td>									
siteJongSiteJong	site		38045 No	No	No	No	No	2016-08-22 0:00:00	0 1
siteJambJa									
SiteBardap AdvBardap AdvNo <th< td=""><td></td><td></td><td>38050</td><td></td><td></td><td></td><td></td><td></td><td></td></th<>			38050						
SiteDeaton Ranch at Walnut MellsDeaton Ranch at Walnut MellsDeaton Ranch at Walnut MellsOther More2005 09-30 0:0001Site1845 NoNoNoNoNoNoNoNoNo2005 09-30 0:0001Site1845 No<	Site		38449 No			No	Unknown	2005-09-30 0:00:00	0 1
Site     VI-VI-F     3842 No     N	Site	Deaton Ranch at Walnut Wells	38450 No	No	No	No	Unknown	2005-09-30 0:00:00	0 1
<ul> <li>Mill Achita 6005</li> <li>Gillespie on Millespie on M</li></ul>	Site		38452 No						
silespin     90031       Silespin     9005       Silespin     9005       Silespin     9007									
sind         Sind <th< td=""><td>Site</td><td></td><td>50093</td><td></td><td></td><td></td><td></td><td></td><td></td></th<>	Site		50093						
site     4016       Site     4017       Site     4018       Site     4018       Site     4002       Site     Animas Phase Sites in Hidalgo County, fortness/Stewart Ranch Site, Stewart Ranch Sit									
site4018SiteMinus Phase Sites in Hidalgo County, Lunch Box Site4002 NoNoNoYesYesSite4002 NoNoNoNoYesYesSite4002 NoNoNoNoYesYesSite5003 H5002 H5002 HSiteSiteSiteAnimas Phase Sites in Hidalgo County, Fortress/Stewart Ranch Site, Stewart Ranch Site, Stewart Ranch Site, Stewart Ranch Site, Stewart Ranch Site5002 HSiteKiteAnimas Phase Sites in Hidalgo County, Hoskin's Site5002 HSiteYesYesKiteAnimas Phase Sites in Hidalgo County, Lunch Box Site5002 HSiteYesYesKiteAnimas Phase Sites in Hidalgo County, Lunch Box Site5002 HSiteYesYesKiteAnimas Phase Sites in Hidalgo County, Chourde Adole Creek Site5003 HNoNoNoYesYesSiteAnimas Phase Sites in Hidalgo County, Chourdale Park Site5003 HNoNoNoNoNoNoNoNoSiteAnimas Phase Sites in Hidalgo County, Chourdale Park Site5003 HSiteNoNoNoNoNoNoNoNoNoSiteAnimas Phase Sites in Hidalgo County, Chourdale Park Site5003 HNo<	site		54016						
Site         54027           Site         54023           Site         54023           Site         54024           Site         54024           Site         54024           Site         54024           Site         54024           Site         54027           Site         54027           Site         54028           Animas Phase Sites in Hidago County, Hoskin's Site         54029           Site         Animas Phase Sites in Hidago County, Hoskin's Site         54029           Site         Animas Phase Sites in Hidago County, Hoskin's Site         54029           Site         Animas Phase Sites in Hidago County, Hoskin's Site         54031           Site         Animas Phase Sites in Hidago County, Libedo Libedo Creek Site         54037           Site         Animas Phase Sites in Hidago County, Cloverdale Park Site         54031           Site         Animas Phase Sites in Hidago County, Cloverdale Park Site         54037           Site         Animas Phase Sites in Hidago County, Cloverdale Park Site         54037           Site         Animas Phase Sites in Hidago County, Cloverdale Park Site         54037           Site         Site         54031         No         No         No	site		54018						
site         540.3           Site         Animas Phase Sites in Hid algo County, Fortness/Stewart Banch Site, Stewart B	site	Animas Phase Sites in Hidalgo County, Lunch Box Site	54020 No	No	No	Yes	Yes		
site         5024           Site         Anianas Phase Sites in Hid algo County, Fortress/Stewart Banch Site, Stewart Banch Site         5024           Site         5002 No         No         No         Yes           Site         Anianas Phase Sites in Hid algo County, Endress/Stewart Banch Site, Stewart Banch Site         5002 No         No         No         Yes           Site         Anianas Phase Sites in Hid algo County, Endress/Stewart Banch Site         5002 No         No         No         Yes           Site         Anianas Phase Sites in Hid algo County, Life Site         5003 No         No         No         Yes           Site         Anianas Phase Sites in Hid algo County, Life Site         5003 No         No         No         Yes           Site         Anianas Phase Sites in Hid algo County, Cloverdale Park Site         5003 No	Site		54023						
site         54027           Site         Animas Phase Sites in Hid algo County, Hoskin's Site         5002 No         No         No         Yes         Yes           Site         Animas Phase Sites in Hid algo County, Little Site         5003 No         No         No         Yes         Yes           Site         Animas Phase Sites in Hid algo County, Digne Creek Site         5031 No         No         No         Yes         Yes           Site         Animas Phase Sites in Hid algo County, Double Adobe Creek Site         5031 No         No         No         Yes         Yes           Site         Animas Phase Sites in Hid algo County, Cloverdale Park Site         5003 No         No         Yes         Yes         2006 10: 19: 0::00:00           Site         Animas Phase Sites in Hid algo County, Cloverdale Park Site         5003 No	Site	Animas Phase Siles in Hidalon County Fortracy/Staural Banch Sile. Council Banch Sile	54024	No	No	Yes	Yes		
Site         Anima's Phase Sites in Hid algo County, Little Site         50/20 No         No         Yes         Yes           Site         Anima's Phase Sites in Hid algo County, Diggen Creek Site         5403 No         No         Yes         Yes         Yes           Site         Anima's Phase Sites in Hid algo County, Double Adobe Creek Site         5403 No         No         Yes         Yes         Yes           Site         Anima's Phase Sites in Hid algo County, Cloverdale Park Site         5403 No         No         Yes         Yes         2006 10:19:0:0:0:0           Site         Anima's Phase Sites in Hid algo County, Cloverdale Park Site         5403 No         No </td <td>site</td> <td></td> <td>54027</td> <td></td> <td></td> <td></td> <td></td> <td></td> <td></td>	site		54027						
Site         5030           Site         5030           Site         5030           Site         5031 No         No         No         No         Yes           Site         5032         5032         5032         5032         5032           Site         Animas Phase Sites in Hid algo County, Cloverdale Park Site         5033 No         No         Yes         Yes         2006 10 19 0:00:00           Site         Animas Phase Sites in Hid algo County, Cloverdale Park Site         5031 No									
Site         Anirus Phase Sites in Hid algo County, Double Adobe Creek Site         5403 No         No         Yes         Yes         2006 10 19 0:00:00           Site         Anirus Phase Sites in Hid algo County, Cloverdale Park Site         5403 No         Yes         Yes         Yes         Yes         Yes         Yes         Yes         Yes         Yes         Yes <td>site</td> <td></td> <td>54030</td> <td></td> <td></td> <td></td> <td></td> <td></td> <td></td>	site		54030						
Sile         Animus Phose Siles in Hidalgo County, County Adole Creek Sile         5403 No         No         Yes         Yes         Yes         2006 10 19 0:00:00           Site         Animas Phase Sites in Hidalgo County, Cloverdale Park Site         5403 No         Yes         Y		Animas Phase Sites in Hidalgo County, Pigpen Creek Site	54031 No 54032	No	No	Yes	res		
Site         54035           Site         54037           Site         54040           Site         54041           Site         54043           Site         54044           Site         54043           Site         54044           Site         54043	site	Animas Phase Sites in Hidalgo County, Double Adobe Creek Site	54033 No					2006 10 19 0:00:00	
Site         54037           Site         54040           Site         54041           Site         54043           Site         54044           Site         54044           Site         54043           Site         54048 No. No. No. Yes. Yes	Site	Annuas enase sites in mulago county, cioverdale Park Site	54035	NO	NU	NU	NU		1
Site A 5401 Site 5404 Site 5404 Site Animas Phase Sites in Hidalgo County, Melate Ruin 54048 No No No Yes Yes	Site		54037						
Sile 54044 Sile 54045 Sile Animas Phase Siles in Hidalgo County, Metate Ruin 54048 NO No No Yes Yes	Site		54041						
Site 54045 Site Animas Plase Sites in Hidalgo County, Metate Ruin 54048 No No No Yes Yes									
	site		54045						
Site 54056	Site		54056			-			
Site 54058	site		54058						

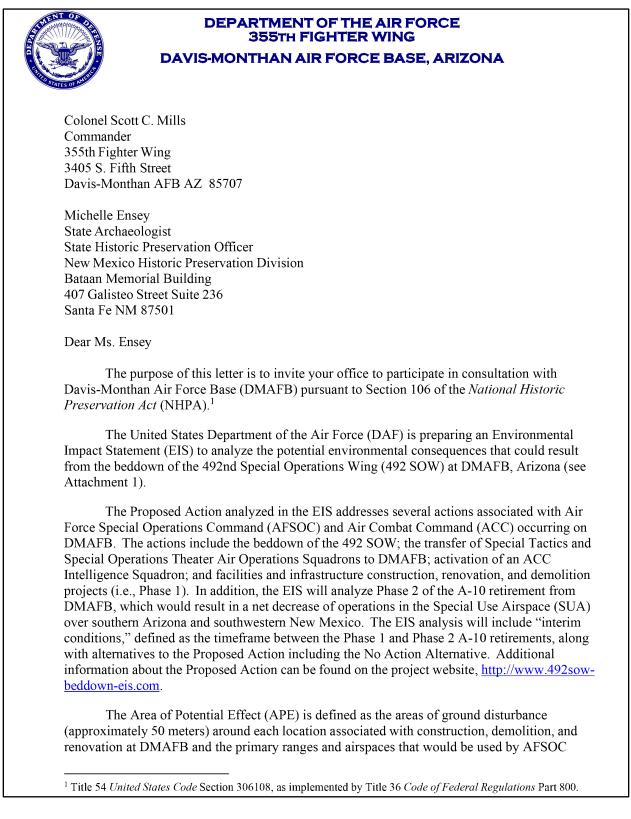
Here         Here <td< th=""><th>SMPrefi</th><th>x sAllas</th><th>A_NumbbCritA1</th><th>bCritB1</th><th>bCritC1</th><th>bCritD1</th><th>INREval d</th><th>EvalDate</th><th>Ineligible</th></td<>	SMPrefi	x sAllas	A_NumbbCritA1	bCritB1	bCritC1	bCritD1	INREval d	EvalDate	Ineligible
Math B <th>Site</th> <th></th> <th>54062</th> <th></th> <th></th> <th></th> <th></th> <th></th> <th></th>	Site		54062						
NoteNo									
Image: state of the s	Site		67961 No						
Here Here Here Here 		El Paso & Southwestern Railroad-Rodeo Station, Rodeo, Rodeo Railroad Yard, Southern Pacific F	67962 No 68028	No	No	Yes	Yes	2015-07-06 0:00:00	
Harding and the second secon	Site		68989						
Here         Here <td< td=""><td>Site</td><td></td><td></td><td></td><td></td><td></td><td></td><td></td><td></td></td<>	Site								
Hardsh and Calls         Hardsh and Calls<	Site		71697						
Answer in the sectorAnswer in the sector	Site								
Biologness         Hate	Site	Cabin Wells, Lone Cabin	72901						
Here         Particle         Particle <td< td=""><td></td><td>GUADALUPE PASS TRIAL</td><td></td><td></td><td></td><td></td><td></td><td></td><td></td></td<>		GUADALUPE PASS TRIAL							
dist         dist <td< td=""><td>Site</td><td>ovarative race mat</td><td>75284</td><td></td><td></td><td></td><td></td><td></td><td></td></td<>	Site	ovarative race mat	75284						
Here         Appendix         Appendix <td< td=""><td></td><td></td><td></td><td></td><td></td><td></td><td></td><td></td><td></td></td<>									
display         display <t< td=""><td>Site</td><td></td><td>76414</td><td></td><td></td><td></td><td></td><td></td><td></td></t<>	Site		76414						
distanticulation         Approx         bit is a set in the set in th				No	No	No	Yes		1
Math         Math <td< td=""><td>Site</td><td></td><td>79732</td><td></td><td></td><td></td><td></td><td></td><td></td></td<>	Site		79732						
Hatter         Hatter<	Site								
distMain part shift in the set of the set	Site								
Indef def in the set of the	Site Site	Animas Phase Sites in Hidalgo County		No	No	Yes	Yes		
Bits Place Start Hindeque frage	Site	FLAT SITE	5402.5						
Set instand strand between the strand stra		Animas Phase Sites in Hidalgo County, Timberlake Ruin, Timberlake/Walnut Creek Ruin							
Second	Site	Battleground Site, Saddle Bronc Site	54039 No	No	Yes	Yes	Yes	2006-10-19 0:00:00	
Harden         Hate         Form         <	Site Site	Animas Phase Sites in Hitlalgo County		No	No	Yes	Yes		
Note of the set o	Site		54047						
Bits         Main         Main <th< td=""><td>Site Site</td><td>Dog Spring, Dog Spring Ranch</td><td></td><td>NO</td><td>NO</td><td>Yes</td><td>res</td><td></td><td></td></th<>	Site Site	Dog Spring, Dog Spring Ranch		NO	NO	Yes	res		
SetSe	Site	Alamo Hueco Ruin, Animas Phase Sites in Hidalgo County	54053 No	No	No	Yes	Yes		
SetSe	Site								
SimultantSimulatattSimultant <td>Site</td> <td></td> <td>54057</td> <td></td> <td></td> <td></td> <td></td> <td></td> <td></td>	Site		54057						
SintSi									
Simultant set in the set of	Site		54063						
SimulationMatrixM	Site								
SetSet is a set is a se	Site								
setSameSam	Site								
setSe	Site		55873						
Similar Simil	Site								
Set9491544	Site								
SingleSing	Site								
SiteSi	Site								
SineSi	Site								
sineS	Site								
SiteJet of the set	Site								
SiteHST BACK MEHST BACK ME<	Site								
SiteInternational BordSitual <td>Site</td> <td>WEST BAKER SITE</td> <td>83.574</td> <td></td> <td></td> <td></td> <td></td> <td></td> <td></td>	Site	WEST BAKER SITE	83.574						
SiteSite is a stateSite is a state		Jensens Wells		No	No	No	Yes		1
filef	Site		85745 No						
SiteSi	Site	The International Border (New Mexico Segment)	85762 No 85768 Yes		No Yes			2023 12 01 11:17:23	1
feeVerify </td <td>Site</td> <td>the mental second from mental seBrend</td> <td>85784</td> <td></td> <td></td> <td></td> <td></td> <td></td> <td></td>	Site	the mental second from mental seBrend	85784						
SiteSi		Vencill Site							
SingleDys/s WollSystemS	Site		85787						
SiteSi	Site Site	Dayle's Well							
SiteSi	Site		85790						
SiteStrong<	Site Site	La Hatina y LOS MOSCOS	85792						
Site       Jose /	Site	Deer Het Gan	85793						
site     sk0-75       Site     sk0-64       Site     sk0-54       Site     <	Site		85795						
she     skeicie       Ste     Ste       Ste     Antelope       Ste     Antelope       Ste     Sto       Ste <td>Site Site</td> <td>Deer Hat Camp</td> <td></td> <td></td> <td></td> <td></td> <td></td> <td></td> <td></td>	Site Site	Deer Hat Camp							
Site       36955         4 mldope       88357         Site       4 mldope         Site       80364 No	Site		86866						
Attlope       88157         Ste       8004 fNo       No       N	Site		86955						
Site     8004 K     No	Site	Antelope	88357						
Site     80048     No	Site			No	No	No	No		1
she     80051       She     80051       She     80142       She     80226       She     80226       She     86239 No     No     No     Unknown     2015.02.12.0.00.00     1       She     86239 No     No     No     No     Unknown     2015.02.12.0.00.00     1       She     96639 No     No     No     No     Unknown     2016.02.12.0.00.00     1       She     96639     96632     96632     96634     96634     96634       She     96636     96636     96636     96636     96636	Site		89048						
she     800.1       she     801.4       She     802.6       She     802.27       She     962.00 No     No     No     Unknown     2016 02.12 0.00.00     1       She     962.00 No     No     No     No     Unknown     2016 02.12 0.00.00     1       She     962.00 No     No     No     No     Unknown     2016 02.12 0.00.00     1       She     9663.1     9663.1     9663.1     9663.1     9663.1     9663.1       She     9663.50 No     No     No     Yes     2016 02.12 0.00.00     1       She     9663.50 No     No     Yes     2016 02.12 0.00.00     1       She     9663.50 No     No     Yes     2016 02.12 0.00.00     1       She     9663.50 No     No     Yes     2016 02.12 0.00.00     1       She     9663.50 No     No     Yes     2016 02.12 0.00.00     1       She     9663.50 No     No     No     Yes     2016 02.12 0.00.00     1       She     Yage Doubt Wells     9663.50 No     No     Yes     Yes     Yes     Yes	Site			No	No	No	Unknown	2016-02-12 0:00:00	1
Site     892.26       Site     896.29 No     No     No     Unknown     2016-02.12.0.00.00     1       Site     966.29 No     No     No     No     Unknown     2016-02.12.0.00.00     1       Site     966.20 No     No     No     No     Unknown     2016-02.12.0.00.00     1       Site     966.31     966.33     5     5     5     5     5       Site     966.35 No     No     No     Yes     2016-02.12.0.00.00     1       Site     966.34     5     5     5     5     5     5       Site     966.35 No     No     No     Yes     2016-02.12.0.00.00     5       Site     966.35     966.36     5     5     5     5     5       Site     966.37     966.37     5     5     5     5     5       Site     966.37     5     5     5     5     5     5       Site     Site     966.37     5     5     5     5     5       Site     Site     966.37     5     5     5     5     5     5       Site     Site     5     5     5     5     5     5     5	Site		89051						
Site     98227       Site     9623 No     No     No     Unknown     2016 02-12 0.00:00     1       Site     9663 No     No     No     No     Unknown     2016-02-12 0:00:00     1       Site     9663 No     No     No     No     No     Unknown     2016-02-12 0:00:00     1       Site     9663 No     9663 No     No     No     No     No     No     No       Site     9663 No     No     No     Yes     Yes     2016-02-12 0:00:00       Site     9663 No     No     No     Yes     Yes     2016-02-12 0:00:00       Site     9663 No     No     No     Yes     Yes     2016-02-12 0:00:00       Site     Vaje de Double Wells     9663 No     No     No     Yes     Yes	Site Site								
site     96630 No     No     No     Unknown     2016-02-12 0.00.00     1       Site     96631     96632     96633       Site     96634     96634       Site     96635     96634       Site     96636     96636       Site     96636     96636       Site     96636     96636       Site     96636     96637	Site		89227						
Site     9631       Site     96632       Site     96633       Site     96634       Site     96635 No< No	Site							2016-02-12 0:00:00	1
Site     96632       Site     96633       Site     96634       Site     96635 No       Site     96635 No       Site     96636       Site     96636       Site     96636       Site     96637       Site     96638	Site		98631				GIAIOWI	2010/02/12 0:00:00	
Site         96634           Site         96635 No         No         Yes         2016-02-12 030000           Site         96636         Site	Site		98632						
Site         96636           Site         98637           Site         Viaje de Double Wells         98638	Site		98634						
Site         96637           Site         Viaje de Double Wells         98638	Site		98635 No	No	No	Yes	Yes	2016-02-12 0:00:00	
Site Viaje de Double Wells 98638	Site		98637						
	Site	Viaje de Double Wells	98638						
	MIC		36053						



		Register	Properties				
OBJECTID	SR_NI	umber sNameOfProperty	bGISAccepted	Status_Description	SHAPE_Length	SHAPE_Area	
	1 2	721 Hatchet Mine, Old 1775 Chiricahua Guild and Gallery	Approved Approved	Filed (completed) Filed (completed)		894827.1434 2813.091777	
Total Number of State Register (SR) Properties:					2		
			7				

	30745									
				Approved					No	
	30748			Approved					No	
	30750			Approved					No	
	30752			Approved					No	
	30754			Approved					No	
	30742			Approved No	No	No	No	No	No	2011-10-15 0:00:00
	30743			Approved					No	
	30744			Approved					No	
	30746			Approved					No	
	30747			Approved					No	
	30749			Approved					No	
	30751			Approved					No	
	40047 Pipeline Road	Multiple	1974-01-01	Proposed No	No	No	No	No	No	2016-08-22 0:00:00
oad	40050 Pipeline Road	Rodeo		Proposed No	No	No	No	Unknown	No	2016-08-24 0:00:00
	40051 near NM Highway 80	Rodeo		Proposed No	No	No	No	No	No	2016-08-22 0:00:00
	40052 Chestnut Street	Rodeo		Proposed No	No	No	No	Unknown	No	2016-08-22 0:00:00
	40053	Rodeo		Proposed No	No	No	No	Unknown	No	2016-08-22 0:00:00
N/A	43861 Homestead Road / County Road 27	Animas vicinity	1925-01-01	Approved Yes	No	No	No	Yes	No	2018-03-29 0:00:00
N/A	43862 Homestead Road / County Road 27	Animas vicinity	1951-01-01	Approved Yes	No	No	No	Yes	No	2018-03-29 0:00:00
N/A	43864 Homestead Road / County Road 27	Animas vicinity	1925-01-01	Approved Yes	No	No	Yes	Yes	No	2018-03-29 0:00:00
N/A	43866		1927-01-01	Approved No	No	No	No	Unknown	No	2018-03-29 0:00:00
N/A	43867 off NM Highway 338	Animas vicinity	1927-01-01	Approved No	No	No	No	Unknown	No	2018-03-29 0:00:00
N/A	43863 Homestead Road / County Road 27	Animas vicinity	1925-01-01	Approved Yes	No	No	Yes	Yes	No	2018-03-29 0:00:00
N/A	43865 Homestead Road / County Road 27	Animas vicinity	1925-01-01	Proposed No	No	No	No	Unknown	No	2018-03-29 0:00:00
N/A	46691	Hachita	1901-01-01	Approved Yes	No	No	Yes	Yes	No	2019-08-28 0:00:00
	49640		1957-01-01	Proposed					No	
	N/A N/A N/A N/A N/A	30752 30734 30742 30743 30744 30744 30746 30745 30746 30747 30749 30751 40047 Pipeline Road 40050 Pipeline Road 40051 near NM Highway 80 40052 Chestnut Street 40053 N/A 43861 Homestead Road / County Road 27 N/A 43865 Homestead Road / County Road 27	90752 30754 30742 30743 30744 30746 30746 30747 30749 30751 40047 Pipeline Road Multiple 40050 Pipeline Road Rodeo 40052 Chestnut Street Rodeo 40052 Chestnut Street Rodeo 40053 Monte Street Rodeo 40053 Homestead Road / County Road 27 Animas vicinity N/A 43863 Homestead Road / County Road 27 Animas vicinity N/A 43863 Homestead Road / County Road 27 Animas vicinity N/A 43863 Homestead Road / County Road 27 Animas vicinity N/A 43863 Homestead Road / County Road 27 Animas vicinity N/A 43863 Homestead Road / County Road 27 Animas vicinity N/A 43863 Homestead Road / County Road 27 Animas vicinity N/A 43865 Homestead Road / County Road 27 Animas vicinity N/A 43865 Homestead Road / County Road 27 Animas vicinity N/A 43865 Homestead Road / County Road 27 Animas vicinity N/A 43865 Homestead Road / County Road 27 Animas vicinity N/A 43865 Homestead Road / County Road 27 Animas vicinity N/A 43865 Homestead Road / County Road 27 Animas vicinity N/A 43865 Homestead Road / County Road 27 Animas vicinity N/A 43865 Homestead Road / County Road 27 Animas vicinity N/A 43865 Homestead Road / County Road 27 Animas vicinity N/A 43865 Homestead Road / County Road 27 Animas vicinity Hachtra	30752           30754           30742           30743           30744           30746           30747           30747           30749           40057 Pipeline Road           40057 Pipeline Road           40050 Pipeline Road           40052 Chestnut Street           40052 Chestnut Street           40053 Long / County Road 27           N/A           43864 Homestead Road / County Road 27           N/A           43865 Homestead Road / County Road 27           Animas vicinity         1927-01-0	30752     Approved       30754     Approved       30743     Approved       30744     Approved       30745     Approved       30746     Approved       30747     Approved       30749     Approved       30751     Approved       40047 Pipeline Road     Multiple     1974-01-01       40050 Pipeline Road     Rodeo     Proposed       40050 Pipeline Road     Rodeo     Proposed       40051 near NM Highway 80     Rodeo     Proposed       40052 Chestnut Street     Rodeo     Proposed       40053 Near Road / County Road 27     Animas vicinity     1951-01-01       N/A     43864 Homestead Road / County Road 27     Animas vicinity     1952-01-01       N/A     43865 Homestead Road / County Road 27     Animas vicinity     1925-01-01     Approved Yes       N/A     43867 off NM Highway 338     Animas vicinity     1927-01-01     Approved No       N/A     43865 Homestead Road / County Road 27     Animas vicinity     1927-01-01     Approved No       N/A     43865 Homestead Road / County Road 27     Animas vicinity     1927-01-01     Approved No       N/A     43865 Homestead Road / County Road 27     Animas vicinity     1927-01-01     Approved No       N/A     43865 H	30752     Approved       30754     Approved No       30743     Approved       30744     Approved       30745     Approved       30746     Approved       30747     Approved       30748     Approved       30749     Approved       30749     Approved       30749     Approved       40050 Pipeline Road     Rodeo     Proposed No       40050 Pipeline Road     Rodeo     Proposed No     No       40051 near NM Highway 80     Rodeo     Proposed No     No       40052 Chestnut Street     Rodeo     Proposed No     No       N/A     43861 Homestead Road / County Road 27     Animas vicinity     1951-01-01     Approved Yes     No       N/A     43865 Homestead Road / County Road 27     Animas vicinity     1925-01-01     Approved Yes     No       N/A     43865 Homestead Road / County Road 27     Animas vicinity     1925-01-01     Approved Yes     No       N/A     43865 Homestead Road / County Road 27     Animas vicinity     1925-01-01     Approved No     No       N/A     43865 Homestead Road / County Road 27     Animas vicinity     1927-01-01     Approved No     No       N/A     43865 Homestead Road / County Road 27     Animas vicinity     1	30752     Approved       30754     Approved       30742     Approved       30743     30744       30744     Approved       30746     Approved       30746     Approved       30747     Approved       30746     Approved       30747     Approved       30747     Approved       30749     Approved       30751     Approved       40047 Pipeline Road     Rodeo       40050 Pipeline Road     Rodeo       40050 Pipeline Road     Rodeo       40052 Chestnut Street     Rodeo       40052 Chestnut Street     Rodeo       40053 Chestnut Street     Rodeo       N/A     43861 Homestead Road / County Road 27     Animas vicinity     1952-01-01     Approved Yes     No     No       N/A     43862 Homestead Road / County Road 27     Animas vicinity     1952-01-01     Approved Yes     No     No       N/A     43862 Homestead Road / County Road 27     Animas vicinity     1952-01-01     Approved No     No     No       N/A     43862 Homestead Road / County Road 27     Animas vicinity     1952-01-01     Approved No     No     No       N/A     43862 Homestead Road / County Road 27     Animas vicinity     1927-01-01	30752       Approved         30754       Approved         30742       Approved         30743       Approved         30744       Approved         30745       Approved         30746       Approved         30747       Approved         30746       Approved         30747       Approved         30746       Approved         30747       Approved         30749       Approved         40047 Pipeline Road       Rodeo       Proposed       No       No       No         40050 Pipeline Road       Rodeo       Proposed       No       No       No       No         40050 Pipeline Road / County Road 27       Animas vicinity       1951-01-01       Approved Yes       No       No       No       No         N/A       43862 Homestead Road / County Road 27       Animas vicinity       1952-01-01       Approved Yes       No       No <td>30752       Approved         30754       Approved         30742       Approved       No       No       No         30743       30740       Approved       No       No       No       No         30744       Approved       Approved       No       No       No       No       No         30746       Approved       Approved       Approved       No       No       No       No         30747       Approved       Approved       Approved       No       No       No       No         30759       Approved       Approved       Approved       No       No       No       No         40057 Pipeline Road       Rodeo       Proposed       No       No       No       No       No         40052 Chestnut Street       Rodeo       Proposed       No       No       No       No       No         N/A       43861 Homestead Road / County Road 277       Animas vicinity       1951-010       Approved Yes       No       No&lt;</td> <td>a) 30752       Approved       No       No       No         b) 2074       Approved       No       No       No       No         a) 30742       Approved       No       No       No       No         a) 30743       Approved       No       Approved       No       No       No         a) 30744       Approved       Approved       No       No       No       No         a) 30744       Approved       Approved       No       No       No       No         a) 30745       Approved       Approved       No       No       No       No         a) 30747       Approved       Approved       No       No       No       No       No         a) 30747       Approved       Approved       Approved       No       No&lt;</td>	30752       Approved         30754       Approved         30742       Approved       No       No       No         30743       30740       Approved       No       No       No       No         30744       Approved       Approved       No       No       No       No       No         30746       Approved       Approved       Approved       No       No       No       No         30747       Approved       Approved       Approved       No       No       No       No         30759       Approved       Approved       Approved       No       No       No       No         40057 Pipeline Road       Rodeo       Proposed       No       No       No       No       No         40052 Chestnut Street       Rodeo       Proposed       No       No       No       No       No         N/A       43861 Homestead Road / County Road 277       Animas vicinity       1951-010       Approved Yes       No       No<	a) 30752       Approved       No       No       No         b) 2074       Approved       No       No       No       No         a) 30742       Approved       No       No       No       No         a) 30743       Approved       No       Approved       No       No       No         a) 30744       Approved       Approved       No       No       No       No         a) 30744       Approved       Approved       No       No       No       No         a) 30745       Approved       Approved       No       No       No       No         a) 30747       Approved       Approved       No       No       No       No       No         a) 30747       Approved       Approved       Approved       No       No<

## 3.2.3 New Mexico State Historic Preservation Office Section 106 Concurrence Letter



pilots (see Attachments 2 and 3). The DAF does not know of any properties of religious and cultural significance within the APE. The DAF has invited tribal nations associated with DMAFB and the subject SUA to consult on this undertaking.

Under the Proposed Action Alternative, as compared to interim conditions, there would be a net annual decrease of 8,828 operations in the airspace and ranges proposed for use once the A-10 aircraft are retired and the 492 SOW is fully operational. Compared to interim conditions, munitions use within Barry M. Goldwater Range would be reduced by 768,185 rounds per year and the use of defensive countermeasures (chaff and flares) would decrease by 45,680 per year. The reduction in aircraft operations, munitions, and countermeasure use would reduce the amount of noise occurring below the airspace proposed for use and on existing ranges. However, when compared to the No Action Alternative, the noise reductions would be less than what would occur compared to interim conditions.

DMAFB has determined that implementation of the undertaking would have no adverse effect on historical properties. Based on the areas and facilities identified on Attachments 2 and 4 and the lack of archeological sites, DMAFB has determined there are no historic properties affected within the portion of the APE located at DMAFB. A number of NRHP eligible properties exist in the portion of the APE beneath the existing airspace (Attachment 3). DMAFB has made a determination that no adverse effects would occur to historic properties in this portion of the APE. The finding of no adverse effects has been made based on the reduction in operations, munition usage, and noise levels previously described. We request your concurrence on these determinations. If we do not hear from you within 30 days after you receive this letter, we will assume that you concur with the finding of no historic properties affected determination. We intend to notify your agency when the Draft EIS is available and welcome comments and input at that time as well. Please inform us if someone else within your agency other than you should receive such notifications.

For questions or comments, please contact Ms. Barbara Long, DMAFB, Cultural Resources and NEPA Manager, via email at <u>Barbara.long.3@us.af.mil</u> or by phone at (520) 228-4035.

The SHPO concurs with the finding of effect as proposed.

For the NM SHPO; HPD log 123981, 123321

Sincerely BREWSTER.CHRISTOPHER.L Digitally signed by

.1387925305 BREWSTE

BREWSTER.CHRISTOPHER.L.1387925305 Date: 2024.09.04 10:28:36 -07'00'

Christopher L. Brewster, P.E., GS-14, DAFC Flight Chief, Installation Management

Attachments:

- 1. Regional Location Map Davis-Monthan AFB
- 2. APE Davis-Monthan AFB
- 3. Davis-Monthan AFB Airspace APE